Lose the plot: cost-effective survey of the Peak Range, central Queensland.

Don W. Butler^a and Rod J. Fensham

Queensland Herbarium, Environmental Protection Agency, Mt Coot-tha Botanic Gardens, Mt Coot-tha Road, Toowong, QLD, 4066 AUSTRALIA. ^aCorresponding author, email: don.butler@epa.qld.gov.au

Abstract: The Peak Range (22° 28' S; 147° 53' E) is an archipelago of rocky peaks set in grassy basalt rolling-plains, east of Clermont in central Queensland. This report describes the flora and vegetation based on surveys of 26 peaks. The survey recorded all plant species encountered on traverses of distinct habitat zones, which included the 'matrix' adjacent to each peak. The method involved effort comparable to a general flora survey but provided sufficient information to also describe floristic association among peaks, broad habitat types, and contrast vegetation on the peaks with the surrounding landscape matrix.

The flora of the Peak Range includes at least 507 native vascular plant species, representing 84 plant families. Exotic species are relatively few, with 36 species recorded, but can be quite prominent in some situations. The most abundant exotic plants are the grass *Melinis repens* and the forb *Bidens bipinnata*. Plant distribution patterns among peaks suggest three primary groups related to position within the range and geology. The Peak Range makes a substantial contribution to the botanical diversity of its region and harbours several endemic plants among a flora clearly distinct from that of the surrounding terrain. The distinctiveness of the range's flora is due to two habitat components: dry rainforest patches reliant upon fire protection afforded by cliffs and scree, and; rocky summits and hillsides supporting xeric shrublands. Plants endemic to the Peak Range are mainly associated with the latter of these habitats.

Cunninghamia (2008) 10(4): 521-538

Introduction

Massive rocky outcrops frequently harbour an interesting and unusual flora (Porembski and Barthlott 2000). Australian rock outcrops are depauperate in specialised succulent lifeforms that have diversified on outcrops in other regions (Hopper *et al.* 1997, Clarke 2002a), but diversification has occurred among scleromorphic shrubs and herbs (Hunter 2003). Limited soil development and low water-holding capacity makes rock outcrops relatively arid environs. Rocky outcrops can provide sharp environmental contrasts with the landscape around them, which makes them interesting models by which to understand factors that control vegetation composition.

Knowledge of the unusual flora of rock outcrops is based mainly on flora surveys and the specimens and subsequent taxonomic descriptions that are their main products. Such knowledge allows regional or broader-scale accounts of biogeographic pattern and endemism (eg. Batianoff *et al.* 1991, Hopper *et al.* 1997). However, more detailed phytosociological and ecological studies of rock outcrop vegetation have generally been based on plot-based surveys (eg. Kirkpatrick *et al.* 1988, Gibson *et al.* 1992, Hunter and Clarke 1998), which require far greater investment of time and resources than flora surveys but yield more detailed insights into patterns and processes. This study attempts to steer a course between these two sampling strategies, to glean some information on pattern and process more typical of plotbased surveys using a plot-free, traverse-survey technique comparable to flora survey in its demand on resources.

Primarily, we provide a descriptive study of the vegetation of an archipelago of prominent rocky peaks set in grassy rolling basalt-plains in semi-arid central Queensland, the Peak Range. Similarities and differences between vegetation of the peaks and surrounding plains are described, and floristic patterns are analysed among peaks and also for habitats within peaks. The ecological processes underlying these patterns are discussed.

Methods

Study area

The Peak Range forms a north-west orientated chain of peaks 66 km from the northern-most Mt Castor (22°28' S 147°53' E) to the southern-most The Woolbale (22°55' S, 148°17' E) (Figure 1). The nearby town of Clermont receives an annual average of 660 mm rainfall, concentrated in the summer

months, and has annual mean maximum and minimum temperatures of 29.7°C and 15.0°C (Australian Bureau of Meteorology 2007).

The Peak Range and the surrounding fertile basalt plains are artefacts of volcanic activity from about 32 to 29 million years ago in the Tertiary period (Willmott 2006). The peaks include steep-sided plugs from volcanic vents, massive thrust domes produced by magma intrusions, and steep-sided basalt hills that are remnants of much-eroded Tertiary lava flows. Figure 2 provides photographs of some Peak Range landscapes.

The Peak Range includes two distinct clusters of plugs and domes of hard, light-coloured trachyte and rhyolite, one at each end of the range (Figure 1). The southern cluster includes the tallest peak in the range, Scotts Peak, which rises from its base at about 420 m ASL to an altitude of 854 m ASL. The middle section of the Peak Range consists of a

series of steep-sided basalt hills, including the mesa-shaped Lords Table Mountain, capped by an erosion resistant layer of trachyandesite or trachyte, overlaying layers of basalt (Willmott 2006). Lords Table Mountain's slopes support the largest area of dry rainforest (semi-evergreen vine-thicket) in the Peak Range, and the 30 m cliffs that surround the mountain's top keep the summit plateau beyond the reach of domestic stock. The grassland vegetation on the plateau has been described (Fensham and Holman 1998) and is recognised as a unique regional ecosystem (11.8.10) within Queensland's state-wide land classification scheme (Sattler and Williams 1999).

Parts of the Peak Range are protected within the Peak Range National Park which has four disjointed sections that cover a total of 2500 ha; Wolfang Peak (172 ha), Gemini Mountains (787 ha), Lords Table (784 ha) and Eastern Peak (761 ha).

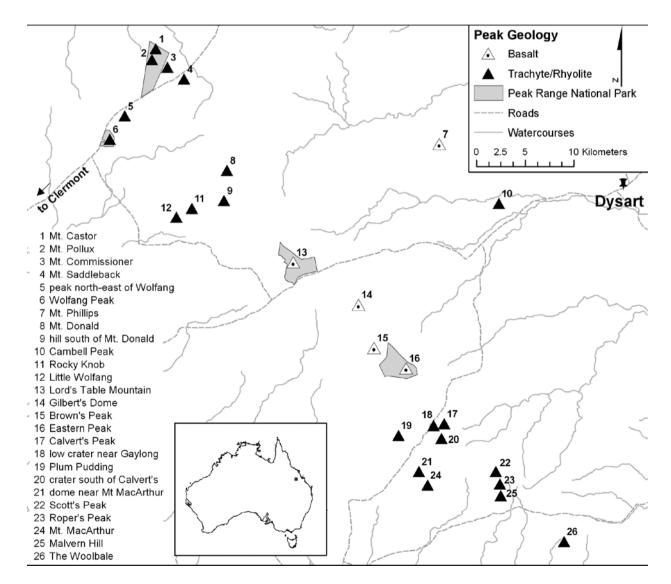


Fig. 1. A map showing the Peak Range National Park and the twenty-six features of the Peak Range included in this study. Symbols differentiate basalt hills from outcrops of trachyte or rhyolite.

Flora data and surveys

Vegetation surveys were undertaken in February and June 2006 and involved making full floristic lists for distinct habitat zones such as skeletal outcrop and soiled lower slopes. A list of species growing on the plain adjacent to each peak was also compiled. Voucher specimens are lodged at the Queensland Herbarium and nomenclature follows Bostock and Holland (2007).

Analysis

Analysis of plant distributions was undertaken at two scales: whole peaks (n = 26); and, individual habitats (n = 69). Flora data for the whole peak scale included 2006 survey data as well as records from the Queensland Herbarium's specimen database (HERBRECS), and previous survey's of Lords Table Mountain (Fensham 1995, Fensham & Holman 1998). A dissimilarity measure based on presence-absence data was calculated using Bray-Curtis Index. Classifications (UPGMA with Beta = -0.1) were run in PATN 3.0. The groups identified in the classification were further assessed in PRIMER 5.1 using ordination (NMDS) to visualise inter-relationships, SIMPER to assess the contributions of individual species to dissimilarity between groups of peaks or habitats, and ANOSIM to assess the robustness of the groups.

Average species richness and percentages of species in lifeform classes were compared between habitat groups using Kruskal-Wallis tests with Wilcoxon rank-sum tests for subsequent pair-wise comparisons where overall differences were significant.

Nestedness in the distributions of species across peaks was assessed using 'The nestedness temperature calculator' of Atmar and Patterson (1995). In a strongly nested system the most hospitable habitat units (peaks in this case) harbour more species, especially uncommon species, whereas the least hospitable harbour a small subset of common species. The program ranks peaks from most to least hospitable and species from most stable (least likely to go extinct) to most tenuous in the system (Atmar and Patterson 1993). Stable species tend to be common or associated with hospitable peaks. The 'calculator' uses randomisation to estimate the probability of the degree of nestedness observed in a dataset occurring by chance.




Fig. 2. Some Peak Range landscapes: **a.** southern section, looking north from Ropers Peak toward Scotts Peak, note the low profile thrust domes in the upper central section of the photograph; **b.** central section with steep-sided basalt hills, looking south from the top of Gilberts Dome to Browns Peak (centre top) and Eastern Peak (behind and left of Browns Peak); **c.** central section, Lords Table looking south from Little Wolfang; **d.** northern section of the range looking north-east from Little Wolfang past Rocky Knob (centre right) to Mt Donald (centre left).

Results

The flora of the Peak Range includes at least 507 native vascular plant species, representing 84 plant families. Exotic plants added a further 36 species and two additional families. A complete list is provided as an Appendix.

Table 1 provides details of plants endemic to the Peak Range as well as those listed as rare or threatened under Queensland's *Nature Conservation Act 1992* (NCA). They occur across the length of the range, and on both basalt and on trachyte/rhyolite peaks. The endemic *Acacia* species and *Plectranthus* species are all associated with very rocky habitats. Another endemic, *Trioncinia patens*, occurs on the lower slopes of three peaks.

Some plant populations on the Peak Range represent substantial range outliers. For example, *Cyperus cunninghamii* subsp. *cunninghamii* occurs atop Mt Castor but the nearest known population is over 800 km to the west near Cloncurry. *Prostanthera lithospermoides* occurs on Mt Donald but its nearest known population is 300 km to the south in the Carnarvon Ranges. Such outliers also tend to be associated with rocky habitats in the Peak Range.

Patterns among peaks

Analysis of plant distributions at the peak-scale, suggests a primary split based on geography rather than geology, between the peaks south from Calverts Peak and those further north (Figure 3, Groups A&B vs. C&D). The only exception was Mt Donald, which is in the northern part of the range but was placed in Group C among peaks from the south. Within the northern section the basalt hills (Group A) were differentiated from the trachyte/rhyolite peaks and domes (Group B). In the south, the major peaks (Group C) were differentiated from lower profile thrust domes which tend to support less variable vegetation (Group D), mainly very open woodlands of yellow-jackets (*Corymbia leichhardtii* and *Corymbia peltata*) with a sparse grassy understorey on shallow stony soil with patches of rock pavement.

Assessment of nestedness across the 26 peaks indicated a strongly non-random arrangement of species across peaks. However, there was also ample evidence for idiosyncratic species distributions, which indicate complex rather than strongly nested patterns. The rank of each peak from most to least hospitable is provided in Figure 3. The three most hospitable peaks were Lords Table Mountain, Mt Castor

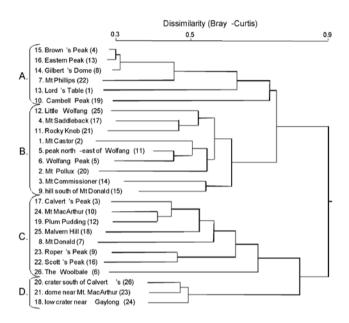


Fig. 3. A dendrogram showing relationships between 26 features of the Peak Range based on plant species presence and absence. Four main groups of peaks are identified by letters and brackets on the left of the diagram. The 'hospitability' rank for each feature, based on nestedness, is provided after its name in brackets. The classification method was flexible UPGMA (Beta = -0.10) on a Bray & Curtis dissimilarity matrix.

Species	NCA status	EPBC status	Endemicity	Peaks (key in fig. 1)
Acacia arbiana	Rare	-	endemic	4, 12, 17, 18, 19, 22, 23, 26
Acacia sp. (D.W. Butler 98)	-	-	endemic	1, 2
Acacia sp. (D.W. Butler+ 178)	-	-	probable endemic	8
Bertya pedicellata	Rare	-	not endemic	1, 4, 6, 8, 11, 17, 22, 23, 26
Cerbera dumicola	Rare		not endemic	26
Dichanthium queenslandicum	Vulnerable	Vulnerable	not endemic	matrix only
Persoonia amaliae	Rare	-	not endemic	23
Plectranthus actites	-	-	endemic	13
Plectranthus sp. (R.J. Fensham RJF5424)	-	-	probable endemic	26
Plectranthus sp. (D.W. Butler 179)	-	-	probable endemic	8
Trioncinia patens	-	-	endemic	1, 15, 16




Fig. 4. Photographs of examples of three broad Habitats identified for the Peak Range. a. Habitat 1, grassy *Eucalyptus orgadophila*, *E. crebra* and *C. erythrophloia* woodland north of Gilberts Dome; b. Habitat 1, grassland and grassy *Eucalyptus orgadophila* woodland north of Wolfang Peak; c. Habitat 2, grassy *Eucalyptus orgadophila* woodland with patchy rainforest shrubs on the steep basaltic slopes of Browns Peak; d. Habitat 2, a mosaic of grassy *Corymbia trachyphloia* woodland, rainforest patches (eg. centre left), and rocky shrubland with spinifex on Mt Pollux; e. Habitat 3, rocky shrubland with low *Eucalyptus exserta* and *Acacia arbiana* on The Woolbale; f. Habitat 3, rocky shrubland atop Ropers Peak.

and Calverts Peak. Between them these three peaks support nearly 70% of the native plants recorded from the peaks.

Lords Table Mountain supports more than twice as many plant species as any other peak and has the greatest concentration of species restricted to one peak, most of which are associated with the extensive dry rainforest on its slopes. However, it also has an endemic plant (*Plectranthus actites*) and the ecosystem on its summit is considered unique in the region. Steep-sided basalt hills like Lords Table Mountain were relatively prominent at the most hospitable end of the nestedness analysis, comprising two of the first four positions, and three of the top eight. The three low domes identified as group D in the classification were identified as the least hospitable parts of the range. Their classification as a separate group is best explained by their depauperate floras, which are a subset of the vegetation of peaks in group C.

Patterns among habitat units on and around the peaks

Drilling down beneath the peak-scale, to assess similarities between the geomorphic habitat units discriminated during the surveys, suggested three primary Habitats:

Habitat 1. Grassy woodlands surrounding most peaks; Habitat 2. A mixture of dry rainforest elements and grassy woodland, and;

Habitat 3. Rocky shrublands and low woodlands, mainly on upper slopes and summits of trachyte peaks.

Photographs of examples of each of the Habitats appear as Figure 4. The vegetation samples classified together as Habitat 1 included all of those of basalt context adjacent to peaks (Figure 5). This shows that vegetation on basalt adjacent to the peaks is consistently distinguishable from that on the peaks (Habitats 1 & 2). The vegetation in Habitat 1 was typically grassy eucalypt woodland (mainly Eucalyptus orgadophila, Eucalyptus crebra and Corymbia erythrophloia) and the landform was typically undulating basalt plain. Common grasses include Heteropogon contortus, Bothriochloa ewartiana, Aristida latifolia, Themeda triandra and Dichanthium sericeum; all of which were much less frequent in Habitats 2 and 3 (Table 2). A few samples from the peaks were also classified into Habitat 1, but they were all grassy woodlands of *Eucalyptus crebra* and occurred on the toe-slopes of The Woolbale, Rocky Knob and Mt Castor.

Habitat 2 occurred on most of the peaks in the northern part of the range, the basalt hills from the central section, and the lower slopes of some of the southern trachyte/rhyolite peaks. Many of the species that differentiate Habitat 2 are associated with dry rainforests in the region (Table 2). Running the habitat classification after excluding species with high fidelity to rainforests produced limited change in classification at the three-group level, and suggests there are other differences. The main change was for the basalt hills, which were classified among the context sites in Habitat 1 when rainforest species were removed.

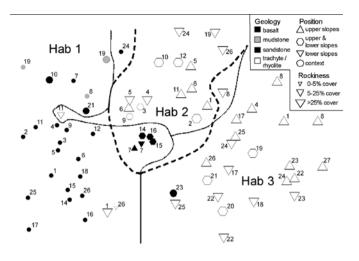


Fig. 5. Two-dimensional ordination (NMDS) of Bray-Curtis similarity in native flora, for habitats across the Peak Range. Symbols differentiates geology (shading), position on peaks (shape), and rockiness (size). Labels identify peaks according to the key provided in Figure 1. Lines differentiate three habitat groups identified by classification (UPGMA) based on all native plants (solid and dashed lines) or based on natives other than rainforest plants (solid and fine-dotted lines).

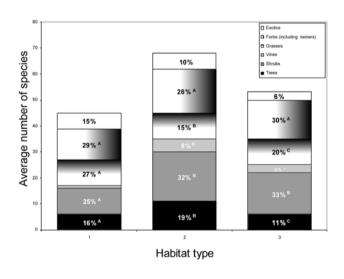


Fig. 6. Average plant species richness by life-form for three Habitats in the Peak Range. Standard Errors for the mean of total native species richness were 2.2, 5.4 and 3.1 for Habitats 1, 2 and 3 respectively. Labels are percentages of native species richness for life-form; superscript "A", "B" and "C" denote significant pairwise differences between habitats (Wilcoxon rank-sum tests) where Kruskal-Wallis tests suggested significant differences across all habitats.

Habitat 2 is a fine scale mosaic of at least two or three distinct plant communities; including grassy woodlands, dry rainforest patches, and shrublands or low woodlands on lithosols. The grassy woodlands in Habitat 2 are most similar to Habitat 1, but there are clear compositional differences. Moving from Habitat 1 to 2 is associated with declining frequency for grassy woodland species such as Dichanthium sericeum, Bothriochloa ewartiana, Brunoniella australis and Atalaya hemiglauca and increasing frequency of other plants common in grassy woodlands on the peaks, such as Cymbopogon queenslandicus and Hibiscus sturtii (Table 2). Likewise, Habitats 2 and 3 share many frequent species but there is a suite of species that differentiates them. Those whose presence indicates Habitat 2 are most common in grassy woodlands (e.g. Themeda triandra and Melhania oblongifolia) or associated with rainforest patches (e.g. Alectryon connatus and Bridelia leichhardtii), and those that indicate Habitat 3 are most common in rocky shrublands and open woodlands (e.g. Acacia julifera and Cleistochloa subjuncea).

At the other end of the spectrum, the samples classified into Habitat 3 included the upper slopes of all of the southern trachyte/rhyolite peaks and of some of the larger such peaks in the north of the range (Mt Donald, Mt Castor and Mt Saddleback). Lower slopes of most of the southern trachyte/ rhyolite peaks were also included in this Habitat, but were placed close together on the ordination suggesting some subtle differences with the upper slopes. The vegetation in Habitat 3 was typically mid-dense to dense shrubland, most commonly dominated by Acacia julifera subsp. curvinervia, Dodonaea lanceolata subsp. subsessilifolia, Leptospermum lamellatum and Xanthorrhoea johnsonii, with emergent low trees, commonly Corymbia trachyphloia, Eucalyptus exserta or Eucalyptus crebra. The herbs in Habitat 3 were quite distinct from those in the other two Habitats. Frequent species with the highest fidelity included Scleria sphacelata, Cheilanthes sieberi, Digitaria breviglumis, Cleistochloa subjuncea, Arundinella nepalensis and Triodia pungens.

In terms of total flora, the peaks supported many more species that were not recorded in the surrounding habitat-matrix than vice-versa. Of 418 species (29 exotic) encountered in the surveys, 192 of them were recorded only on peaks; whereas, only 40 species (five exotic) were recorded adjacent to peaks but not on them. The same pattern occurred for families, with 22 families recorded on the peaks but not the matrix, and only four families found in the matrix unrecorded on the peaks. Families with the most species were very similar on both the peaks and the surrounding landscape. The seven most speciose families in both were Poaceae, Fabaceae, Asteraceae, Mimosaceae, Euphorbiaceae, Myrtaceae and Malvaceae, but their order varied slightly. At the family level the greatest change from the matrix onto the peaks was increasing richness among Cyperaceae, Lamiaceae and Adiantaceae, and the addition of a suite of families represented by one or two rainforest species.

Habitat samples on the peaks had much greater average plant species richness than those adjacent to the peaks (Habitat 2&3 >> Habitat 1, p = 0.0005, Figure 6). Within Habitat 2, the habitat samples from steep-sided basalt peaks had much higher average richness than those from trachyte/rhyolite peaks (87 vs. 53 species).

Exotic plants account for only 7% of the flora in the Peak Range. The most abundant is red natal grass, Melinis repens. It is the only weed that is abundant on the shallow soils that support the most unique components of the Peak Range's flora. It was the dominant grass on rocky parts of many peaks, particularly in the southern part of the range (peaks in Groups 3&4). Generally the weediness of the flora was greatest off the peaks, equivalent to 15% of the native flora in Habitat 1, and declined with increasing rockiness to about 5% of the number of native species in Habitat 3. Several weed species were associated with shadier, fire-protected pockets most prevalent in Habitat 2, including Bidens bipinnata, Opuntia tomentosa and Solanum seaforthianum. Buffel grass, Pennisetum ciliare, was frequent around the peaks and in Habitat 2, but was rarely dominant. Mt Lowe, in the southern part of the range is completely infested by buffel grass. It was excluded from the analyses in this report because of its weediness.

The three Habitats differ considerably in terms of plant lifeforms. The main difference is that the vegetation on the peaks supports many more woody plant species than the vegetation around them. Trees, shrubs and vines all accounted for a much larger proportion of the total flora in the two Habitats on the peaks (Figure 6).

Discussion

The Peak Range is typical of Australian outcrop archipelagos in sharing considerable similarity with the surrounding matrix at the family level, but exhibiting some marked contrasts at the species level (Clarke 2002a). Other similarities with Australian rock outcrop systems include: a lack of highly specialised, often succulent, plant life forms found on some outcrops internationally (Porembski and Barthlot 2000); the presence of resurrection ferns in the genus *Cheilanthes*; the presence of a small number of succulent species uncommon in the surrounding matrix (e.g. *Portulaca bicolor* and *Hoya australis*); the presence of several endemic species restricted to the rock outcrops and; the presence of several plant populations well beyond the core of their geographic range (Hopper *et al.* 1997, Clarke 2002a).

The Peak Range contributes significantly to botanical diversity in its region because overlap between the species found on peaks and in the surrounding basaltic landscape is strongly asymmetric, and because the floras of the peaks are richer than on adjacent landforms. This level of distinctness between the flora of a set of rocky habitat islands and the surrounding matrix is perhaps unusually high for Australian Species

Table 2. Frequencies in Peak Range habitat groups of species that distinguish the habitat groups. Shaded cells indicate pairwise habitat comparisons for which each species was among the strongest contributors to dissimilarity, with black cells showing increasing frequency upslope and grey indicating decreasing frequency.

Alphitonia excelsa
Heteropogon contortus
Scleria sphacelata
Pandorea pandorana
Ehretia membranifolia
Brachychiton australis
Alectryon connatus
Bridelia leichhardtii
Cheilanthes sieberi/nudiuscula
Erythroxylum australe
Carissa ovata
Ficus rubiginosa
Digitaria breviglumis
Enneapogon lindleyanus
Atalaya hemiglauca
Bothriochloa ewartiana
Alstonia constricta
Cleistochloa subjuncea
Brunoniella australis
Themeda triandra
Maytenus disperma
Jasminum didymum
Secamone elliptica
Dichanthium sericeum
Croton phebalioides
Acacia julifera subsp. curvinervia
Corymbia trachyphloia
Arundinella nepalensis
Arundinella nepalensis Dodonaea lanceolata var. subsessilifolia
Arundinella nepalensis
Arundinella nepalensis Dodonaea lanceolata var. subsessilifolia
Arundinella nepalensis Dodonaea lanceolata var. subsessilifolia Xanthorrhoea johnsonii
Arundinella nepalensis Dodonaea lanceolata var. subsessilifolia Xanthorrhoea johnsonii Amaranthus mitchellii/interputus
Arundinella nepalensis Dodonaea lanceolata var. subsessilifolia Xanthorrhoea johnsonii Amaranthus mitchellii/interputus Alyxia ruscifolia
Arundinella nepalensis Dodonaea lanceolata var. subsessilifolia Xanthorrhoea johnsonii Amaranthus mitchellii/interputus Alyxia ruscifolia Ancistrachne uncinulata
Arundinella nepalensis Dodonaea lanceolata var. subsessilifolia Xanthorrhoea johnsonii Amaranthus mitchellii/interputus Alyxia ruscifolia Ancistrachne uncinulata Ficus opposita
Arundinella nepalensis Dodonaea lanceolata var. subsessilifolia Xanthorrhoea johnsonii Amaranthus mitchellii/interputus Alyxia ruscifolia Ancistrachne uncinulata Ficus opposita Melhania oblongifolia
Arundinella nepalensis Dodonaea lanceolata var. subsessilifolia Xanthorrhoea johnsonii Amaranthus mitchellii/interputus Alyxia ruscifolia Ancistrachne uncinulata Ficus opposita Melhania oblongifolia Corymbia erythrophloia
Arundinella nepalensis Dodonaea lanceolata var. subsessilifolia Xanthorrhoea johnsonii Amaranthus mitchellii/interputus Alyxia ruscifolia Ancistrachne uncinulata Ficus opposita Melhania oblongifolia Corymbia erythrophloia Aristida latifolia Cyanthillium cinereum
Arundinella nepalensis Dodonaea lanceolata var. subsessilifolia Xanthorrhoea johnsonii Amaranthus mitchellii/interputus Alyxia ruscifolia Ancistrachne uncinulata Ficus opposita Melhania oblongifolia Corymbia erythrophloia Aristida latifolia Cyanthillium cinereum Panicum effusum
Arundinella nepalensis Dodonaea lanceolata var. subsessilifolia Xanthorrhoea johnsonii Amaranthus mitchellii/interputus Alyxia ruscifolia Ancistrachne uncinulata Ficus opposita Melhania oblongifolia Corymbia erythrophloia Aristida latifolia Cyanthillium cinereum Panicum effusum Leptospermum lamellatum
Arundinella nepalensis Dodonaea lanceolata var. subsessilifolia Xanthorrhoea johnsonii Amaranthus mitchellii/interputus Alyxia ruscifolia Ancistrachne uncinulata Ficus opposita Melhania oblongifolia Corymbia erythrophloia Aristida latifolia Cyanthillium cinereum Panicum effusum Leptospermum lamellatum Cymbopogon queenslandicus
Arundinella nepalensis Dodonaea lanceolata var. subsessilifolia Xanthorrhoea johnsonii Amaranthus mitchellii/interputus Alyxia ruscifolia Ancistrachne uncinulata Ficus opposita Melhania oblongifolia Corymbia erythrophloia Aristida latifolia Cyanthillium cinereum Panicum effusum Leptospermum lamellatum Cymbopogon queenslandicus Psydrax johnsonii
Arundinella nepalensis Dodonaea lanceolata var. subsessilifolia Xanthorrhoea johnsonii Amaranthus mitchellii/interputus Alyxia ruscifolia Ancistrachne uncinulata Ficus opposita Melhania oblongifolia Corymbia erythrophloia Aristida latifolia Cyanthillium cinereum Panicum effusum Leptospermum lamellatum Cymbopogon queenslandicus Psydrax johnsonii Hibiscus sturtii
Arundinella nepalensis Dodonaea lanceolata var. subsessilifolia Xanthorrhoea johnsonii Amaranthus mitchellii/interputus Alyxia ruscifolia Ancistrachne uncinulata Ficus opposita Melhania oblongifolia Corymbia erythrophloia Aristida latifolia Cyanthillium cinereum Panicum effusum Leptospermum lamellatum Cymbopogon queenslandicus Psydrax johnsonii Hibiscus sturtii Abutilon spp.
Arundinella nepalensis Dodonaea lanceolata var. subsessilifolia Xanthorrhoea johnsonii Amaranthus mitchellii/interputus Alyxia ruscifolia Ancistrachne uncinulata Ficus opposita Melhania oblongifolia Corymbia erythrophloia Aristida latifolia Cyanthillium cinereum Panicum effusum Leptospermum lamellatum Cymbopogon queenslandicus Psydrax johnsonii Hibiscus sturtii Abutilon spp. Drypetes deplanchei
Arundinella nepalensis Dodonaea lanceolata var. subsessilifolia Xanthorrhoea johnsonii Amaranthus mitchellii/interputus Alyxia ruscifolia Ancistrachne uncinulata Ficus opposita Melhania oblongifolia Corymbia erythrophloia Aristida latifolia Cyanthillium cinereum Panicum effusum Leptospermum lamellatum Cymbopogon queenslandicus Psydrax johnsonii Hibiscus sturtii Abutilon spp. Drypetes deplanchei Plumbago zeylanica
Arundinella nepalensis Dodonaea lanceolata var. subsessilifolia Xanthorrhoea johnsonii Amaranthus mitchellii/interputus Alyxia ruscifolia Ancistrachne uncinulata Ficus opposita Melhania oblongifolia Corymbia erythrophloia Aristida latifolia Cyanthillium cinereum Panicum effusum Leptospermum lamellatum Cymbopogon queenslandicus Psydrax johnsonii Hibiscus sturtii Abutilon spp. Drypetes deplanchei Plumbago zeylanica Aristida ramosa
Arundinella nepalensis Dodonaea lanceolata var. subsessilifolia Xanthorrhoea johnsonii Amaranthus mitchellii/interputus Alyxia ruscifolia Ancistrachne uncinulata Ficus opposita Melhania oblongifolia Corymbia erythrophloia Aristida latifolia Cyanthillium cinereum Panicum effusum Leptospermum lamellatum Cymbopogon queenslandicus Psydrax johnsonii Hibiscus sturtii Abutilon spp. Drypetes deplanchei Plumbago zeylanica Aristida ramosa Psydrax saligna
Arundinella nepalensis Dodonaea lanceolata var. subsessilifolia Xanthorrhoea johnsonii Amaranthus mitchellii/interputus Alyxia ruscifolia Ancistrachne uncinulata Ficus opposita Melhania oblongifolia Corymbia erythrophloia Aristida latifolia Cyanthillium cinereum Panicum effusum Leptospermum lamellatum Cymbopogon queenslandicus Psydrax johnsonii Hibiscus sturtii Abutilon spp. Drypetes deplanchei Plumbago zeylanica Aristida ramosa Psydrax saligna Eucalyptus exserta
Arundinella nepalensis Dodonaea lanceolata var. subsessilifolia Xanthorrhoea johnsonii Amaranthus mitchellii/interputus Alyxia ruscifolia Ancistrachne uncinulata Ficus opposita Melhania oblongifolia Corymbia erythrophloia Aristida latifolia Cyanthillium cinereum Panicum effusum Leptospermum lamellatum Cymbopogon queenslandicus Psydrax johnsonii Hibiscus sturtii Abutilon spp. Drypetes deplanchei Plumbago zeylanica Aristida ramosa Psydrax saligna Eucalyptus exserta Eucalyptus crebra
Arundinella nepalensis Dodonaea lanceolata var. subsessilifolia Xanthorrhoea johnsonii Amaranthus mitchellii/interputus Alyxia ruscifolia Ancistrachne uncinulata Ficus opposita Melhania oblongifolia Corymbia erythrophloia Aristida latifolia Cyanthillium cinereum Panicum effusum Leptospermum lamellatum Cymbopogon queenslandicus Psydrax johnsonii Hibiscus sturtii Abutilon spp. Drypetes deplanchei Plumbago zeylanica Aristida ramosa Psydrax saligna Eucalyptus exserta

1 vs. 2	1 vs. 3	2 vs. 3	% Hab 1	% Hab 2	% Hab 3
			15	90	96
			88	65	26
			0	30	87
			27	85	43
	_		54	80	4
			15	80	26
			8	80	13
			0	80	9
			0	25	78
			50	25 75	43
			50	75	13
			0	75	26
			0	25	20 74
			73	55	35
			73	25	4
			73	25	0
			38	70	48
			0	10	70
			69	40	35
			65	50	26
			4	50 60	65
		-	35	65	22
			15	65	26
			65	25	20
			12	25 65	0 4
			0	0	65
			0	20	61
			0	20	61
			0	0	61
			0	0	61
			27	60	30
			0	60	43
			12	60	13
			4	60	13
			58	50	9
			58	50 45	0
			58	5	4
			15	35	57
			12	30	57
			0	30 30	57
			12	55	52
			12	55	43
			4	55	43 43
			19	55	43 0
			0	55	17
			4	55	9
			54	50	4
			4	30 25	4 52
				10	52
			50	40	48
			38	40 50	48
			0	50 50	4 26
	-		0	50	20

outcrop archipelagos, especially given its quite low rainfall. Generally, the overlap between floras on rock outcrops and the surrounding matrix increases as rainfall decreases (Hopper *et al.* 1997, McGann 2002). Clarke (2002b) found granite outcrops in the New England Tableland bioregion in eastern Australia, with rainfall between 750 mm and 1250 mm per annum, shared more species with their forest surrounds than vice versa; the opposite of the pattern found in the Peak Range. The geological contrast between the outcrops and matrix in the Peak Range are more substantial than in the granite system reported on by Clarke (2002b), however even the basalt peaks in this study were distinct from their surrounds, confirming that landform is itself important to the distinctiveness of the vegetation on the peaks (Clarke 2002a).

Species that were recorded only on the peaks and not on the surrounding plains fall into two broad classes; species associated with shrublands and low open woodlands on rock pavements and lithosols, and species associated with dry rainforest in fire protected pockets associated with cliffs and scree on the peaks. These two groups strongly influenced vegetation similarity between peaks. Both groups are highly dissimilar at the generic level to the flora of the basaltic terrain around the peaks, and the dry rainforest plants make the flora of Habitat 2 quite distinct at the plant family level.

The endemic plants of the Peak Range are mainly associated with rocky terrain. This is the case for *Acacia arbiana*, and *Plectranthus actites* as well as the un-named *Acacia* from Gemini Peaks, the potentially new *Acacia* from Mt Donald and the two potentially new *Plectranthus* species from The Woolbale and Mt Donald. This substantial list, to which *Trioncinia patens* must also be added, highlights the importance of the Peak Range to regional botanical diversity, but this importance is also clear in the whole flora.

The much greater species richness of the peaks compared to the matrix is most likely because of greater fine-scale habitat diversity on the peaks, due to the influence of geomorphic variation (slopes, summits, cliff-breaks, and rock-slabs) on key physical processes such as water movement, soil development and fire behaviour.

Much of the marked increase in woody plants between the matrix and the peaks is probably related to fire protection, especially for Habitat 2 with its characteristic component of plants associated with dry rainforest. Protection from high fire frequency, provided in the Peak Range by rocky outcrops, gullies and scree-slopes, is key habitat-component for dry rainforest plants in Central Queensland (Fensham 1995). The shrubby vegetation associated with rocky and shallow soils in Habitat 3 typically includes fewer trees than Habitat 2 does, but still supports many more woody species than the vegetation surrounding the peaks in Habitat 1. Shrubs are often prominent on shallow soils associated with rock outcrops in Australia (Clarke 2002a), probably because the soils are too shallow and freely draining to support trees. The trees that do occur in Habitat 3 (*Eucalyptus exserta* and

Corymbia trachyphloia) also often occur on shallow welldrained soils in sandstone landscapes.

The connection between the flora of sandstone landscapes and the southern trachyte peaks, predominant in Habitat 3, is particularly clear on Scotts and Ropers Peaks, which have a skirt of sandstone around their base and support several species more typically found on sandstone, including Acacia gnidium, Dampiera discolor, Lysicarpus angustifolius, Persoonia amaliae and Prostanthera leichhardtii. Other sandstone-associated scleromorphic species occur more broadly across the Peak Range, generally on the upper slopes and shallow rocky soils, such as Cleistochloa subjuncea, trachyphloia, Corymbia Leptospermum lamellatum, Triodia pungens and Xanthorrhoea johnsonii. Whether this connection with the region's sandstone flora has more to do with water and freely draining soils, or rock type and lower pH and nutrient status, is an interesting but open question. The association of Habitat 3 with the run-off areas on upper slopes suggests that drainage is perhaps the key feature, but drought and soil nutrition are clearly not mutually exclusive factors and weighing their relative importance will be difficult. Our impression is that beyond a weak association between substantial rainforest development and south and easterly aspects (in run-on topographic positions), there does not appear to be a strong effect of aspect on vegetation in the Peak Range.

Consequences for conservation and management

The Peak Range contains at least three, quite distinct botanic and geographic sections: the northern and southern trachyte features and the central basalt hills. The current extent of the Peak Range National Park covers sections of the northern trachyte/rhyolite peaks and the central basalt hills, including many of the peaks highlighted as most hospitable to plant diversity in the Peak Range by analysis of nestedness. However, the National Park does not include any part of the southern end of the range, which appears to be its most distinctive section. Consideration may be given to adding some of the southern peaks to the Peak Range National Park, however the Peak's generally rocky and steep geomorphology lends most of them considerable protection from grazing and there are no threats that would obviously be alleviated by placing the peaks within a conservation reserve.

The best conservation strategy is likely to revolve around working with landholders to manage threats. Buffel grass probably represents the greatest potential threat to the native vegetation of the Peak Range, particularly to fire-sensitive dry rainforest species. Buffel grass seems to be implicated in a grass-fire cycle (D'Antonio and Vitousek 1992). The growth potential of buffel grass seems to increase the susceptibility of dry rainforest to incursion by fire (sensu Panton 1993). It is difficult to envisage effective control of *Melinis repens*, given its wind-dispersal and the extent of the infestation. Feral animals currently seem to pose little threat. We saw only limited sign of pigs and the range is remarkable in the absence of feral goats that plague so many other rocky habitats in semi-arid Australia.

Cattle grazing may be an issue for *Trioncinia patens*, which is arguably the most threatened plant species in the Peak Range. Two of the three known populations of *Trioncinia patens* occur within the Peak Range NP (Holland and Butler 2007). *Trioncinia retroflexa*, the closest relative of *Trioncinia patens*, is highly sensitive to continuous grazing (Fensham *et al.* 2002). Two of the populations of *Trioncinia patens* are currently exposed to low levels of grazing at the base of Browns and Eastern Peaks. Intensification of grazing in these areas should be avoided, particularly during the summer when the species flowers and seeds.

Methodological considerations

The traverse-survey method employed in this study provided sufficient information to describe relationships among peaks, identify broad habitat types, and identify differences between the vegetation of the peaks and that of the surrounding landscape matrix. The main short-coming of the method concerns resolution of the habitat units, particularly in Habitat 2 which clearly included several quite distinct vegetation classes that would perhaps have been discriminated using plot based survey techniques. However, a plot-based survey would have to have been extensive to overcome this problem, especially with random plot placement. A very substantial advantage with our technique is that comprehensive survey data, including information on rare species, is attainable with a reasonable effort: in this case, survey of 25 separate peaks in 12 days field work.

In Australia, 'plotless' vegetation surveys have most widely been used in rainforest. For example, the seminal work of Webb, Tracey and Williams (1984) as well as that of Russell-Smith (1991) and Fensham (1995), were all based on plotless inventories. The technique is also well suited to rock outcrop surveys, not least because the patchy nature of rock-outcrop vegetation, including large areas of bare rock, can be problematic for plot based surveys. Another important feature of the survey technique employed here, which is recommended for any survey of poorly known rock outcrop vegetation, is including the 'matrix' in the survey, enabling comparisons across outcrop boundaries.

Conclusions

The Peak Range harbours several endemic plants among a diverse flora which is clearly distinct from that of the surrounding terrain. The distinctiveness of the range's flora is due to two habitat components: dry rainforest patches reliant upon fire protection afforded by the peaks, and a scleromorphic flora associated with shallow soils and rock pavements. The endemic species of the Peak Range are mainly associated with the latter of these, which lends them considerable natural protection from potential threats, including fire and grazing.

Acknowledgements

Thanks to the many landholders who allowed access to their properties. Thanks to Cameron Slatyer and Jane Ambrose (Department of Environment, Canberra) for supporting the survey. Jane, Peta McGee and Russell Fairfax provided enthusiastic assistance with the survey work. John Neldner and Sandy Pollock provided helpful comments on early drafts.

References

- Atmar W. and Patterson B.D. (1993) The measure of order and disorder in the distribution of species in fragmented habitat. *Oecologia* 96: 373-382.
- Atmar W. and Patterson B.D. (1995) The nestedness temperature calculator: a visual basic program, including 294 presenceabsence matrices. AICS Research Inc., University Park NM and The Field Museum Chicago.
- Australian Bureau of Meteorology (2007) Climate statistics for Clermont provided online at http://www.bom.gov.au/climate/ averages/tables/cw_035019.shtml . Last accessed 29th August 2007.
- Batianoff G.N., Specht R.L. and Reeves R.D. (1991) The serpentinite flora of the humid subtropics of eastern Australia. *Proceedings* of the Royal Society of Queensland 101: 137-157.
- Bostock P.D. and Holland A.E. (*eds*) (2007) *Census of the Queensland Flora 2007*. Queensland Herbarium, Environmental Protection Agency, Brisbane.
- Clarke P.J. (2002a) Habitat islands in fire-prone vegetation: do landscape features influence community composition? *Journal of Biogeography* 29: 677-684.
- Clarke P.J. (2002b) Habitat insularity and fire response traits: evidence from a sclerophyll archipelago. *Oecologia* 132: 582-591.
- D'Antonio, C.M. & Vitousek, M. (1992) Biological invasions by exotic grasses, the grass/fire cycle, and global change. *Annual Review of Ecology and Systematics* 23: 63-87.
- Fensham, R.J. (1995) Floristics and environmental relations of inland dry rainforest in north Queensland, Australia. *Journal of Biogeography* 22: 1047-1063.
- Fensham R.J. and Holman J.E. (1998) The vegetation of a mesa plateau in central Queensland. *Cunninghamia* 5: 619-631.
- Fensham R.J., Fairfax R.J. and Holman J.E. (2002) Response of a rare herb (*Trioncinia retroflexa*) from semi-arid tropical grassland to occasional fire and grazing. *Austral Ecology* 27: 284-290.
- Gibson N., Brown M.J., Williams K. and Brown A.V. (1992) Flora and vegetation of ultramafic areas in Tasmania. *Australian Journal of Ecology* 17: 297-303.
- Holland A.E. and Butler D.W. (2007) *Trioncinia patens* A.E.Holland & D.W.Butler (Asteraceae: Coreopsideae: Chrysanthellinae), a new and endangered species from central Queensland. *Austrobaileya* 7: 567-571
- Hopper S.D., Brown A.P. and Marchant N.G. (1997) Plants of Western Australian granite outcrops. *Journal of the Royal Society of Western Australia* 80: 141-158.

- Hunter J.T. (2003) Persistence on inselbergs: the role of obligate seeders and resprouters. *Journal of Biogeography* 30: 497-510.
- Hunter J.T. and Clarke P.J. (1998) The vegetation of granitic outcrop communities on the New England batholith of eastern Australia. *Cunninghamia* 5: 547-618.
- Kirkpatrick J.B., Fensham R.J., Nunez M. and Bowman D.M.J.S. (1988) Vegetation-radiation relationships in the wet-dry tropics: granite hills in northern Australia. *Vegetatio* 76: 103-112.
- McGann T.D. (2002) How insular are ecological 'islands'? An example from the granitic outcrops of the New England batholith of Australia. *Proceedings of the Royal Society of Queensland* 110: 1-13.
- Panton, W.J. (1993) Changes in post world war II distribution and status of monsoon forests in the Darwin area. *Australian Geographer* 24: 50-59.
- Porembski S. and Barthlott W. (eds) (2000) Inselbergs, biotic diversity of isolated rock outcrops in tropical and temperate regions. Ecological Studies, Vol. 146. Springer, Berlin.
- Russell-Smith J. (1991) Classification, species richness and environmental relationships of monsoon rainforest in northern Australia. *Journal of Vegetation Science* 2: 259-278.
- Sattler, P.S., Williams, R.D. (eds) (1999) The conservation status of Queensland's bioregional ecosystems. Environmental Protection Agency, Brisbane.
- Webb L.J., Tracey J.G. and Williams W.T. (1984) A floristic framework for Australian rainforests. *Australian Journal of Ecology* 9: 169-198.
- Willmott W. (2006) Rocks and landscapes of the National Parks of Central Queensland. Geological Society of Australia, Queensland Division, Brisbane, pp 170.

Manuscript accepted 15 September 2008

Appendix – Plants of the Peak Range. Names of exotic species are preceded by '*'. Life form codes are f – forb, g – grass, s - shrub, t - tree, v - vine, w - twiner. '(rf)' indicates 'rainforest species'. The remaining columns detail numbers of records from various sources: 'n Peaks' is the number of Peaks from which a taxon is known (from any of the sources used); 'n Context' is the number of context sites in which each taxa was encountered in this survey; 'Fensham & Holman' indicates those species recorded from Lord's Table Mountain in the surveys of Fensham and Holman (1998); 'Fensham's Dry RF' indicates species recorded from dry rainforest on Lords Table Mountain in the survey by Fensham (1995); 'HERBRECS' is the number of specimen records from peaks in the Peak Range held at the Queensland Herbarium prior to this survey. Nomenclature after Bostock and Holland (2007).

	Life form	n Peaks	n Context	Fensham & Holman	Fensham's Dry RF	HERBRECS
Angiosperms	-					
Acanthaceae						
Brunoniella australis	f	19	16	1	-	-
Pseuderanthemum	f	8	1	1	1	2
variabile Rostellularia adscendens	f	6	4	_	_	_
Aizoaceae	1	Ū	•			
Zaleya galericulata	f	2	5			_
Amaranthaceae	1	2	5			
Achyranthes aspera	f	12	6	1		_
Alternanthera	f	2	0	1		1
denticulata	•	_	-	-	-	-
Alternanthera nana Amaranthus mitchellii	f	7	-	1	-	1
and/or A. interruptus	f	20	6	-	-	-
Deeringia amaranthoides	f	4	-	-	1	-
Nyssanthes erecta	f	1	4	-	-	-
Anacardiaceae Euroschinus falcatus var. angustifolius Apiaceae	t (rf)	19	-	1	1	2
Platysace valida	s	8	-	-	-	-
Apocynaceae						
Alstonia constricta	t	28	9	1	1	-
Alyxia ruscifolia	s (rf)	26	-	1	1	2
Carissa ovata	s	20	12	1	1	-
Cerbera dumicola	t	1	-	-	-	-
Parsonsia lanceolata	v	13	3	1	1	-
Parsonsia plaesiophylla	v (rf)	13	-	1	1	1
Parsonsia rotata	v (rf)	1	-	-	-	1
Araliaceae						
Polyscias elegans	t (rf)	9	-	1	1	1
Asclepiadaceae						
*Gomphocarpus physocarpus	f	-	-	-	-	-

	Life form	n Peaks	n Context	Fensham & Holman	Fensham's Dry RF	HERBRECS		Life form	n Peaks	n Context	Fensham & Holman	Fensham's Dry RF	HERBRECS
Hoya australis	v	10	-	1	1	-	Bignoniaceae		20	-			
Marsdenia microlepis	V	20	3	1	-	1	Pandorea pandorana	v	30	5	1	-	-
Marsdenia pleiadenia	v (rf)	2	1	-	1	-	Boraginaceae Ehretia membranifolia	G	20	- 12	-	-	-
Marsdenia viridiflora subsp. viridiflora	v	2	1	1	-	-	*Heliotropium	S	20	12	-	-	1
Sarcostemma viminale							amplexicaule	f	-	-	-	-	-
subsp. brunonianum	s	5	-	-	-	-	Heliotropium brachygyne	f	2	-	1	-	1
Secamone elliptica	v	23	3	1	1	1	Trichodesma zeylanicum	f	4	2	-	-	1
Tylophora erecta	s	3	-	-	-	-	Cactaceae						
Asteraceae							*Opuntia stricta	s	-	-	1	-	-
Acmella grandiflora	f	2	_	1	_	1	*Opuntia tomentosa	s	-	9	1	1	-
var. brachyglossa		-	2	1		1	Caesalpiniaceae						
*Bidens bipinnata	f f	2	3	1	-	1	Cassia brewsteri	s	10	8	-	-	-
Brachyscome microcarpa Calotis cuneata	1 f	Z	2	1	-	1	Chamaecrista absus	f	6	3	1		1
Calotis lappulacea	f	- 3	2	-	-	-	var. <i>absus</i>	1	0	3	1	-	1
Cassinia laevis	s	4	-	_	-	-	Chamaecrista mimosoides	f	2	-	1	-	1
Chrysocephalum		2		1		1	Chamaecrista nomame	f	1	-	-	-	-
apiculatum	f	2	-	1	-	1	Lysiphyllum carronii	t	2	5	-	-	-
*Conyza aegyptiaca	f	-	-	-	-	-	Senna aciphylla	s	4	1	-	-	1
*Conyza bonariensis	f	-	-	-	-	-	Senna barclayana	s	2	-	-	-	-
Cyanthillium cinereum	f	21	4	1	-	-	Senna gaudichaudii	s	2	-	-	-	1
*Emilia sonchifolia	f	-	1	-	-	-	Senna artemisioides						
Epaltes australis Glossocardia bidens	f f	2 2	-	1 1	-	1 1	nothosubsp. <i>coriacea</i>	s	-	1	-	-	_
Giossocarata biaens Gynura drymophila	f	1	-	1	-	1	(formerly Senna						
Olearia canescens	s	1	-	-	-	-	nemophila) Senna surattensis						
*Parthenium		1	10				subsp. <i>retusa</i>	S	1	-	1	-	-
hysterophorus	f	-	19	1	-	-	Campanulaceae						
Peripleura bicolor	f	4	1	-	-	-	Isotoma axillaris	f	1	-	-	-	1
Peripleura diffusa	f	1	-	-	-	-	Lobelia quadrangularis	f	2	-	1	-	1
Peripleura hispidula	f	12	6	1	-	1	Wahlenbergia gracilis	f	9	-	1	-	1
Pluchea dentex Pseudognaphalium	f	1	1	-	-	-	Capparaceae						
luteoalbum	f	1	-	-	-	1	Apophyllum anomalum	s	-	3	-	-	-
Pterocaulon redolens	f	1	-	-	-	1	Capparis arborea	s (rf)	1	-	1	-	-
Pterocaulon serrulatum	f	5	_	_	_	-	Capparis canescens	s	12	8	-	-	-
var. serrulatum				1		1	Capparis lasiantha	W	12	9	-	-	-
Pterocaulon sphacelatum *Schkuhria pinnata	f f	8	- 1	1	-	1 1	Capparis loranthifolia	s (rf)	7	1	-	-	1
Senecio bathurstianus	f	- 1	1	-	-	1	Capparis mitchellii	s f	-	1	-	-	-
Senecio brigalowensis	f	1	_	_	_	1	Cleome viscosa	Ι	16	6	-	-	-
Sigesbeckia fugax	f	2	_	_	_	-	Caryophyllaceae	0	_				
Sigesbeckia orientalis	f	8	-	1	-	1	Polycarpaea corymbosa	f	5 2	-	-	-	-
*Sonchus oleraceus	f	-	-	-	-	1	Polycarpaea spirostylis	f	2	-	-	-	1
*Tagetes minuta	f	-	-	1	-	1	Celastraceae			10			
*Tridax procumbens	f	-	-	-	-	1	Denhamia oleaster.	S	11	10	-	1	-
Trioncinia patens	f	1	2	-	-	1	Elaeodendron australe	S	5	1	-	1	1
Vittadinia pterochaeta	f	2	-	1	-	1	Maytenus cunninghamii Maytenus disperma	S	12 29	12 2	- 1	- 1	1 1
Vittadinia sulcata	f	2	-	1	-	1		S	29	2	1	1	1
Wedelia spilanthoides	f	4	2	-	-	-	Chenopodiaceae	c	1	1		1	
Xerochrysum bracteatum	f	16	4	1	-	3	Atriplex muelleri Chenopodium pumilio	f f	1	1	-	1	-
*Zinnia peruviana	f	-	1	-	-	-	Chenopodium pumilio	1	1	-	-	-	-

		Life form	n Peaks	n Context	Fensham & Holman	Fensham's Dry RF	HERBRECS		Life form	n Peaks	n Context	Fensham & Holman	Fensham's Dry RF	HERBRECS
$ \begin{array}{c c c c c c c c c c c c c c c c c c c $	Einadia hastata	f	4	-	-	-	-		f	2	-	1	-	1
Sabala kali f 1 1 3 - - Scleria nghacekatas f 1 2 1 1 - 2 antiscantholes f - 3 - - - Differinces Sclerolaena hicornis f - 3 - - - Differinces Cusiaccae - - Differinces - <td>Einadia nutans</td> <td></td> <td>10</td> <td></td> <td>-</td> <td>-</td> <td>-</td> <td></td> <td>f</td> <td>2</td> <td>-</td> <td>_</td> <td>-</td> <td>_</td>	Einadia nutans		10		-	-	-		f	2	-	_	-	_
		f	1	13	-	-	-	-			2	1	1	-
		f	-	2	-	-	-		f	27	1	-	-	2
		f	-	3	-	-	-							
$ \begin{array}{c c c c c c c c c c c c c c c c c c c $	Sclerolaena muricata	f	-	3	-	-	-	Hibbertia stricta	f	5	-	-	-	-
$ \begin{array}{c c c c c c c c c c c c c c c c c c c $	Clusiaceae							Droseraceae						
Hyperican japonicum f 1 - 1 - Febraceae Colchicaceae Diosyros humilis 1 (rf) 13 2 1 1 1 Commeliance Erythroxylaceae Erythroxylaceae Solution 30 10 1 - 2 Commeliancese Erythroxylaceae Solution	Hypericum gramineum	f	1	-	-	-	-	Drosera indica	f	1	-	1	-	_
Colchiaceae Diospyros humilis t (rf) 13 2 1 1 1 Iphigenia indica f 2 - 1 - 1 Erythroxylaneae Combretaces Erythroxylaneaes S 30 10 1 - 2 Commelina ceae - - - - Exphorbiaceae - - - - Convoluaceae - - - - - Breyria viscosa var. s 3 -	Hypericum japonicum	f	1	-	1	-	-							
	Colchicaceae								t (rf)	13	2	1	1	1
	Iphigenia indica	f	2	-	1	-	1		t (II)	15	-	1	1	1
Terminalia oblongata s 1 7 - - 1 Euphorbiaceae Commelinaceas Acalypha eremorum s(rf) 9 2 1	Combretaceae								ç	30	10	1	_	2
Commelinacese Acalypha eremorum s (rf) 9 2 1 1 1 Commelina ensifolia f 21 2 1 - - Bertya pedicellata s 22 - - - 7 Murdannia graminea f 1 - 1 - - Bertya pedicellata s 22 - - 7 Convolutaceae - - Bertya pedicellata s 14 - 1 1 - - - - - - - - - - - 1 1 - 1 1 - - - 1 - - - - - - - - - - - - - - - - <td>Terminalia oblongata</td> <td>s</td> <td>1</td> <td>7</td> <td>-</td> <td>-</td> <td>1</td> <td></td> <td>3</td> <td>50</td> <td>10</td> <td>1</td> <td>-</td> <td>2</td>	Terminalia oblongata	s	1	7	-	-	1		3	50	10	1	-	2
$ \begin{array}{cccccccccccccccccccccccccccccccccccc$	Commelinaceae							-	s (rf)	9	2	1	1	1
$ \begin{array}{c cccc} Murdannia graminea & f & 1 & - & - & - & - & - & - & - & - & -$	Commelina ensifolia	f	21	2	1	-	-		. ,		-	-	-	7
$ \begin{array}{c} \textbf{Convolvulaceae} \\ Dichondra repens & f & 1 & - & 1 & - & - & - & Bridelia leichhardtii & t(rf) & 20 & - & 1 & 1 & - & - & - & 1 \\ pomoeabrownii & w & 6 & 2 & - & - & - & Chamaesyce biorwaxa & f & 1 & - & - & - & - & 1 \\ pomoeabrownii & w & 2 & - & - & - & - & Chamaesyce dallachyana & f & 2 & - & - & - & - & - \\ pomoea gracilis & w & 1 & - & - & - & - & - & Chamaesyce dallachyana & f & 2 & - & - & - & - & - \\ pomoeabrownii & w & 2 & - & 1 & - & - & - & - & Chamaesyce dallachyana & f & 2 & - & - & - & - & - \\ pomoea gracilis & w & 1 & - & - & - & - & - & Chamaesyce dallachyana & f & 2 & - & - & - & - & - \\ pomoea gracilis & w & 1 & - & - & - & - & - & Chamaesyce dullachyana & f & 2 & - & - & - & - & - \\ pomoea plebia & w & 4 & 2 & 1 & - & 1 & * & Chamaesyce firsa & f & - & - & - & - & - & - \\ pomoea polymorpha & w & 2 & - & 1 & - & 1 & * & Chamaesyce firsa & f & - & - & - & - & - & - \\ Polymeria pusilla & f & 5 & 6 & - & - & 1 & hyssopifolia & f & - & - & - & - & - & - \\ Polymeria pusillaceae & & & & & - & - & - & - & Chamaesyce mitchelliana & f & 2 & - & - & - & - & - \\ Cucurbisaceae & & & & & & - & - & - & Flueggea leucopyrus & s(rf) & 14 & 12 & 1 & - & 2 \\ Muka maderaspatana & w & 2 & - & - & - & - & - & Eluporpia decaisnei & f & 3 & - & 1 & - & - & - \\ Sicyos australis & w(rf) & 3 & - & - & - & - & - & - & Phyllanhus & f & 1 & - & - & - & - \\ Cyperus sufax & f & 1 & 2 & 1 & - & - & - & - & - & - & - & - & -$	Murdannia graminea	f	1	-	-	-	-	Beyeria viscosa var.	s	3	-	_	-	_
$ \begin{array}{ccccc} Dichondra repens & f & 1 & - & 1 & - & - & Bridelia leichhardtii & t(ft) & 20 & - & 1 & 1 & - \\ Evolvulus alsinoides & f & 18 & 5 & 1 & - & - & - & Chamaesyce inversa & f & 1 & - & - & - & 1 \\ Domoea brownii & w & 6 & 2 & - & - & - & Chamaesyce dallachyana & f & 2 & 7 & - & - & - & - \\ Ipomoea gracilis & w & 1 & - & - & - & - & Chamaesyce dallachyana & f & 2 & - & - & - & - & - \\ Ipomoea gracilis & w & 1 & - & - & - & - & - & Chamaesyce dallachyana & f & 2 & - & - & - & - & - \\ Ipomoea gracilis & w & 1 & - & - & - & - & - & Chamaesyce dallachyana & f & 2 & - & - & - & - & - & - \\ Ipomoea gracilis & w & 1 & - & - & - & - & - & Chamaesyce dallachyana & f & 1 & - & 1 & - & - & - & - \\ Ipomoea gracilis & w & 1 & - & - & - & - & - & Chamaesyce dallachyana & f & - & - & - & - & - & - & - \\ Ipomoea polymorpha & w & 2 & - & 1 & - & 1 & * & Chamaesyce first & f & - & - & - & - & - & - & - \\ Polymeria pusilla & f & - & 1 & - & - & - & 1 & 1 & N \\ Polymeria pusilla & f & - & 1 & - & - & - & - & Chamaesyce mitchelliana & f & 2 & - & - & - & - & - \\ Crassulaceae & & & & & Croan phebalioides & s(ff) & 17 & 3 & - & 1 & 1 & 3 \\ Euphorbia tannensis & f & 3 & - & 1 & - & 1 & 1 & 3 \\ Euphorbia tannensis & f & 3 & - & 1 & - & 1 & 1 & 3 \\ Euphorbia cannersis & f & 3 & - & 1 & - & - & - & - & - & - \\ Cyperacea & & & & & & - & - & - & - & - & - & - $	Convolvulaceae										_	1	1	_
$ \begin{array}{c ccccccccccccccccccccccccccccccccccc$	Dichondra repens	f	1	-	1	-	-				-		-	_
$ \begin{array}{cccccccccccccccccccccccccccccccccccc$	Evolvulus alsinoides	f	18	5	1	-	-				-	-	-	1
$ \begin{array}{c c c c c c c c c c c c c c c c c c c $	Ipomoea brownii	w	6	2	-	-	-	-	f	2	7	-	-	-
$ \begin{array}{c ccccccccccccccccccccccccccccccccccc$	•	w	2	-	-	-	-		f	2	-	-	-	-
$\begin{array}{cccccccccccccccccccccccccccccccccccc$		W			-	-	-	Chamaesyce drummondii	f	1	-	1	-	-
$ \begin{array}{cccccccccccccccccccccccccccccccccccc$					-	-	-	*Chamaesyce hirta	f	-	-	-	-	-
$\begin{array}{c c c c c c c c c c c c c c c c c c c $					1	-		2	f	_	_	-	_	_
$\begin{array}{c} \mbox{Crassulaceae} \\ *Bryophyllum \\ delagoense \\ \mbox{Cucurbitaceae} \\ \hline \\ \mbox{Cyperaceae} \\ \hline \\ \mbox{Cyperaceae} \\ \hline \\ \mbox{Cyperus solutions} \\ \mbox{f} \\ \mbo$			5		-	-	I	2 1 5		2				
		1	-	1	-	-	-	-			-	-	-	-
$\begin{array}{c c c c c c c c c c c c c c c c c c c $								-			3	-		
Cucurbitaceaesubsp. $eremophila$ 15-1-1Cucumis melow1Flueggea leucopyruss (rf)14121-2Mukia maderaspatanaw2Leptopus decaisnei var. decaisneif-12Mukia maderaspatanaw2Leptopus decaisnei var. decaisneif1Sicyos australisw (rf)3Monotaxis macrophyllaf11 <td< td=""><td></td><td>f</td><td>-</td><td>-</td><td>1</td><td>1</td><td>2</td><td></td><td></td><td></td><td>-</td><td>1</td><td>1</td><td>1</td></td<>		f	-	-	1	1	2				-	1	1	1
Mukia maderaspatanaw2Leptopus decaisnei var. decaisneif-1Sicyos australisw (rf)3decaisneif1Cyperaceae121Petalostigma pubescenst54Bulbostylis barbataf121maderaspatensisf241Cyperus bifaxf121maderaspatensisf1571-1Cyperus concinnusf2-1-1Phyllanthus virgatusf1-1Subsp. cunninghamiif1Sauropus trachyspermusf1Cyperus dietrichiaef1-1Alysicarpus muellerif1Cyperus fulvusf8-1-11 <td></td> <td></td> <td></td> <td></td> <td></td> <td></td> <td></td> <td>subsp. eremophila</td> <td></td> <td>3</td> <td>-</td> <td>1</td> <td>-</td> <td>1</td>								subsp. eremophila		3	-	1	-	1
$\begin{array}{c ccccccccccccccccccccccccccccccccccc$	Cucumis melo	w	1	-	-	-	-	ee 11	s (rf)	14	12	1	-	2
Site of adsirationw (fi)3-1CyperaceaeMonotaxis macrophyllaf1Bulbostylis barbataf2Petalostigma pubescenst54Cyperus bifaxf121Phyllanthusf241Cyperus concinnusf2-1-1Phyllanthus virgatusf1571-1Cyperus concinnusf1Phyllanthus virgatusf1571-1Cyperus concinnusf1Poranthera microphyllaf1-1-1Cyperus cunninghamiif11Cyperus dietrichiaef11Calaropus muellerif1-1Cyperus fulvusf8-1-11Calaropus muellerif1Cyperus fulvusf511111Calaropus muellerif1Cyperus gracilisf511111Calaropus muellerif1- </td <td>Mukia maderaspatana</td> <td>w</td> <td>2</td> <td>-</td> <td>-</td> <td>-</td> <td>-</td> <td></td> <td>f</td> <td>-</td> <td>1</td> <td>-</td> <td>-</td> <td>-</td>	Mukia maderaspatana	w	2	-	-	-	-		f	-	1	-	-	-
Petalostigma pubescenst54Bulbostylis barbataf2Petalostigma pubescenst54Cyperus bifaxf121maderaspatensisf241Cyperus concinuusf2-1-1Phyllanthus virgatusf1571-1Cyperus concinuusf1Poranthera microphyllaf1-1Cyperus dietrichiaef11 <td>Sicyos australis</td> <td>w (rf)</td> <td>3</td> <td>-</td> <td>-</td> <td>-</td> <td>-</td> <td></td> <td>f</td> <td>1</td> <td></td> <td></td> <td></td> <td></td>	Sicyos australis	w (rf)	3	-	-	-	-		f	1				
Bulbostylis barbataf2PhyllanthusCyperus bifaxf121maderaspatensisf241Cyperus concinnusf2-1-1Phyllanthus virgatusf1571-1Cyperus concinnusf2-1-1Phyllanthus virgatusf1571-1Cyperus concinnusf1Sauropus trachyspermusf1-1Cyperus dietrichiaef11Poranthera microphyllaf1-1Cyperus dietrichiaef11Poranthera microphyllaf1-1 <td>Cyperaceae</td> <td></td> <td></td> <td></td> <td></td> <td></td> <td></td> <td></td> <td></td> <td></td> <td>-</td> <td>-</td> <td>-</td> <td>-</td>	Cyperaceae										-	-	-	-
$\begin{array}{c ccccccccccccccccccccccccccccccccccc$	-			-	-	-	-				-			1
$\begin{array}{c ccccccccccccccccccccccccccccccccccc$				2		-	-				-	-	-	-
Cyperus cunninghamiif1Sauropus trachyspermusf-1Cyperus dietrichiaef11 $Fabaceae$ $Aeschynomene brevifoliaf1Cyperus difformisf1-1Alysicarpus muellerif-1Cyperus fulvusf8-1-1Cajanus reticulatus var.w21Cyperus gracilisf51111reticulatusw1Cyperus leiocaulonf3Crotalaria papuanaw1Cyperus microcephalusf9**Crotalaria incanaf-31-1Cyperus squarrosusf2-1-1**Crotalaria junceaf-11Cyperus squarrosusf2-1-1**Crotalaria junceaf-11Cyperus squarrosusf2-1-1**Crotalaria junceaf-11Cyperus squarrosusf2-1-1*Crotalaria junce$		f	2	-	1	-	1				/		-	1
Cyperus dietrichiaef11Fabaceaevar. dietrichiaef11Aeschynomene brevifoliaf1Cyperus difformisf1-1Alysicarpus muellerif-1Cyperus fulvusf8-1-1Cajanus reticulatus var.w21Cyperus gracilisf51111reticulatusw1Cyperus leiocaulonf3Crotalaria papuanaw1Cyperus microcephalusf9*Crotalaria incanaf-31-1subsp. microcephalusf2-1-1*Crotalaria incanaf-31-1Cyperus squarrosusf2-1-1*Crotalaria junceaf-11		f	1	-	-	-	-	1 1		-	- 1	-	-	-
var. dietrichiae111Aeschynomene brevifoliaf1Cyperus difformisf1-1Alysicarpus muellerif1Cyperus fulvusf8-1-1Cajanus reticulatus var.w21Cyperus gracilisf51111reticulatusw1Cyperus leiocaulonf3Crotalaria brevisf1Cyperus microcephalusf9*Crotalaria incanaf-31-1Cyperus squarrosusf2-1-1*Crotalaria junceaf-11Eimbristylis dichotomaf151-1*Crotalaria medicaningf-11		c												
Cyperus fulvusf8-1-1Cajanus reticulatus var. reticulatusw21Cyperus gracilisf511111reticulatus Canavalia papuanaw1Cyperus leiocaulonf3Crotalaria brevisf1Cyperus microcephalus subsp. microcephalusf9*Crotalaria incana 	var. dietrichiae			-	-	-	1			1	-	-	-	-
Cyperus jariusf5111reticulatusw21Cyperus gracilisf51111reticulatusw1Cyperus leiocaulonf3Crotalaria papuanaw1Cyperus nicrocephalusf9Crotalaria incanaf1subsp. microcephalusf2-1-1*Crotalaria incanaf-31-1Cyperus squarrosusf2-1-1*Crotalaria junceaf-11-Fimbristylis dichotomaf151-1*Crotalaria medicaningaf-11-				-	1	-	-		f	-	1	-	-	-
Cyperus gracuis 1 5 1				-	-	-		5	w	2	1	-	-	-
Cyperus microcephalus f 9 - - *Crotalaria incana f 1 -				1	1	1	1		w	1	-	-	-	-
subsp. microcephalus19211111Cyperus squarrosusf2-1-1subsp. incanaf-11Cyperus squarrosusf2-1-1*Crotalaria junceaf-11-Fimbristylis dichotomaf151-1Crotalaria medicaninga	21			-	-	-	-		f	1	-	-	-	-
Cyperus squarrosus f 2 - 1 - 1 *Crotalaria juncea f - 1 1		f	9	-	-	-	-		f	-	3	1	-	1
Fimbristylis dichotoma f 15 1 Crotalaria medicaginea		f	2	-	1	-	1		f	-	1	1	-	-
var. medicaginea	Fimbristylis dichotoma	f	15	-	1	-	-	Crotalaria medicaginea	f	-	1	-	-	-

	Life form	n Peaks	n Context	Fensham & Holman	Fensham's Dry RF	HERBRECS		Life form	n Peaks	n Context	Fensham & Holman	Fensham's Dry RF	HERBRECS
Crotalaria montana	f	1	-	-	-	1	Hemerocallidaceae						
Daviesia filipes	s	3	-	-	-	-	Dianella	f	1	-	-	-	-
Desmodium	w	3	2	-	-	-	brevipedunculata Dianella caerulea	f	6		1		1
brachypodum Desmodium							Dianella longifolia	f	7	-	1	-	1
campylocaulon	w	-	2	-	-	-	Dianella nervosa	f	1	1	_		1
Desmodium gunnii	w	1	-	1	-	-	Tricoryne elatior	f	4	-	-	-	1
Desmodium	w	5	-	1	-	1	Hypoxidaceae	1	т		1		1
rhytidophyllum Desmodium varians	W	2	_	1	-	-	Hypoxis arillacea	f	1	_	_	_	1
Erythrina vespertilio	t	7	3	-	-	_	Hypoxis artitacea Hypoxis hygrometrica						1
Galactia sp. indet.	w	1	-	_	_	1	var. villosisepala	f	2	-	1	-	1
Galactia tenuiflora	w	13	9	1	_	-	Juncaceae						
Gastrolobium			,	1		1	Juncus aridicola	f	2	-	1	-	1
grandiflorum	f	1	-	-	-	1	Lamiaceae						
Glycine latifolia	w	-	2	-	-	-	Anisomeles malabarica	f	2	-	-	-	2
Glycine tabacina	W	2	-	1	-	1	Clerodendrum	s	12	4	1		1
Glycine tomentella	W	2	-	1	-	1	floribundum			-	1	-	1
Hardenbergia	w	6	-	-	-	1	Mentha grandiflora	f	9	1	-	-	-
perbrevidens		14	1			1	Plectranthus actites	f	4	-	1	1	2
Hovea longipes	S	14	1	-	-	1	Plectranthus graveolens	f	11	-	-	-	1
Hovea tholiformis	S	1	-	- 1	-	-	Plectranthus parviflorus	f	1	-	-	-	1
Indigastrum parviflorum	f	2	-	1	-	1	Plectranthus sp. nov. 1?	f	1	-	-	-	-
Indigofera australis	S	12	4	-	-	-	Plectranthus sp. nov. 2?	f	1	-	-	-	-
Indigofera brevidens	S	12	1	-	-	1	Prostanthera leichhardtii Prostanthera	S	5	1	-	-	2
Indigofera colutea	S	1	1	-	-	-	lithospermoides	s	2	-	-	-	-
Indigofera hirsuta	S	4	-	1	-	1	Spartothamnella juncea	s	2	-	-	-	-
Indigofera linifolia	S	5	6	-	-	-	Lauraceae						
Indigofera linnaei	S	3	2	1	-	-	Cassytha pubescens	f	-	1	-	-	-
Indigofera pratensis	S	4	3 1	-	-	-	Laxmanniaceae						
Indigofera sp. indet.	S	- 3	1	-	-	-	Eustrephus latifolius	w	14	5	1	-	1
Jacksonia scoparia *Macroptilium	S	3	-	-	-	-	Lomandra filiformis	f	2	-	-	-	-
lathyroides	w	-	1	-	-	-	Lomandra longifolia	f	11	2	1	-	1
Rhynchosia minima	w	8	10	1	-	-	Lomandra multiflora	f	1	-	_	_	_
*Stylosanthes scabra	f	-	-	-	-	-	subsp. <i>multiflora</i>	1	1				
Tephrosia astragaloides	s	1	-	-	-	-	Loranthaceae	f	1				1
Tephrosia barbatula	s	2	1	-	-	-	Amyema villiflora	1	1	-	-	-	1
Tephrosia filipes subsp.	s	2		1		1	Lythraceae Ammannia multiflora	f	2		1		1
filipes	3	2		1		1	Rotala mexicana	f	2	-	1	-	1
<i>Tephrosia</i> sp. (Ilfracombe R.D.Law AQ238393)	s	1	-	-	-	-	Malvaceae		2	-	1	-	1
<i>Tephrosia</i> sp. (Miriam Vale E.J.Thompson+	s	1	-	-	-	1	Abelmoschus ficulneus Abutilon auritum and/or	f	-	1	-	-	-
MIR33) Vigna lanceolata	w	2				_	A <i>leucopetalum</i> and/or A. <i>micropetalum</i> and/or	f	14	8	-	1	4
Vigna tanceotata Vigna radiata	w	2	2	_	_	- 1	A. micropetatum and/or A. nobile						
Zornia muriculata subsp.		_	4	-	-		Abutilon otocarpum	f	7	1	-	-	-
muriculata	f	2	-	1	-	1	Abutilon oxycarpum	f	8	3	1	-	1
Goodeniaceae							Gossypium australe	f	2	2	-	-	-
Dampiera discolor	f	7	1	-	-	1	Hibiscus heterophyllus	s	10	-	-	-	-
Goodenia grandiflora	f	5	-	1	-	2	Hibiscus meraukensis	s	2	-	-	-	-
Goodenia rotundifolia	f	5	-	-	-	-	Hibiscus sturtii	s	22	2	1	-	1
Haloragaceae	-	2					Hibiscus trionum var.	f	2	4	1		
Gonocarpus teucrioides	f	3	-	-	-	-	vesicarius	I	L	4	1	-	-

	Life form	n Peaks	n Context	Fensham & Holman	Fensham's Dry RF	HERBRECS		Life form	n Peaks	n Context	Fensham & Holman	Fensham's Dry RF	HERBRECS
Hibiscus vitifolius	s	1	-	-	_	_	Ficus rubiginosa	t	25	-	_	1	3
*Malvastrum	f		17	1	_	_	Ficus virens	t (rf)	2	-	1	1	_
americanum		-		1	-	-	Trophis scandens	v (rf)	1	-	_	_	-
Sida atherophora	f	3	2	-	-	-	Myoporaceae						
Sida fibulifera	f	2	4	-	-	-	Eremophila deserti	s	1	1	-	-	-
Sida sp. (cf S.	f	4	2	-	-	-	Eremophila longifolia	s	1	-	-	-	-
<i>cunninghamii</i>) <i>Sida</i> sp. (Greenvale							Eremophila mitchellii	s	1	7	-	-	-
R.J.Fensham 1150)	f	6	1	-	-	1	Myoporum acuminatum	s	1	1	-	-	-
*Sida spinosa	f	-	15	1	-	-	Myrsinaceae						
Sida subspicata	f	6	3	1	-	-	Myrsine variabilis	s	6	-	-	1	-
Meliaceae							Myrtaceae						
Melia azedarach	t	9	-	1	1	2	Callistemon sp. (Ropers						
Owenia acidula	t	4	11	-	-	-	Peak P.I.Forster	s	12	-	1	-	3
Turraea pubescens	t (rf)	10	3	-	1	-	PIF7208)		1				
Menispermaceae							Corymbia citriodora	t	1	-	-	-	-
Pleogyne australis	v (rf)	1	1	-	-	-	Corymbia clarksoniana	t	3 8	- 7	-	-	-
Stephania japonica	v	2	-	-	1	-	Corymbia dallachiana	t	8 10	7 14	-	-	-
Tinospora smilacina	v	6	-	1	-	-	Corymbia erythrophloia Corymbia leichhardtii	t t	10	14	-	-	-
Mimosaceae							Corymbia peltata	t t	5	1	-	-	-
Acacia amblygona	s	4	-	-	-	1	Corymbia tessellaris	ι t	5	- 1	-	-	-
Acacia aprepta	S	1	-	-	-	-	Corymbia trachyphloia	t t	20	-	-	-	2
Acacia arbiana	s	15	-	-	-	5	Eucalyptus apothalassica	t	4	_	_	_	-
Acacia bancroftiorum	S	5	1	-	-	-	Eucalyptus crebra	t	20	12	_	_	_
Acacia bidwillii	S	2	8	-	-	-	Eucalyptus exserta	t	16	-	1	-	1
Acacia burdekensis	S	1	-	-	-	-	Eucalyptus exserta Eucalyptus melanophloia	t	2	3	-	-	-
Acacia cretata	S	4	1	-	-	1	Eucalyptus microcarpa	t	2	-	1	-	1
Acacia decora	S	7	5	1	-	1	Eucalyptus moluccana	t	1	-	_	-	1
Acacia excelsa	t	3	4	-	-	-	Eucalyptus orgadophila	t	9	12	-	-	2
*Acacia farnesiana	S	-	7	-	-	-	Eucalyptus populnea	t	-	-	-	-	-
Acacia gnidium	S	7	-	-	-	3	Gossia bidwillii	t (rf)	3	-	1	-	1
Acacia harpophylla Acacia julifera subsp.	t	-	6	-	-	-	Leptospermum	s	19	-	_	-	_
curvinervia	s	15	1	-	-	1	lamellatum Lantaanarmuum naalaatum		9				
Acacia juncifolia	s	2	-	-	-	-	Leptospermum neglectum Lysicarpus angustifolius	s t	5	-	-	-	-
Acacia leiocalyx	s	-	1	-	-	-	Melaleuca bracteata	t	1	1	-	_	-
Acacia macradenia	s	5	-	-	-	-	Nyctaginaceae	ι	1	1	-	-	-
*Acacia nilotica	t	-	1	-	-	-	Boerhavia sp. indet.	f	9	10	_	-	-
Acacia rhodoxylon	t	1	1	-	-	-	Oleaceae		,	10			
Acacia salicina	t	8	4	-	-	-	Jasminum didymum	v	18	9	-	_	_
Acacia shirleyi	t	-	1	-	-	-	Jasminum simplicifolium	v	18	2	1	1	-
Acacia sp. (Gemini	s	2	-	-	-	-	Notelaea microcarpa	s	17	4	1	1	1
Peaks) <i>Acacia</i> sp. (Mt Donald)	s	2	_	_	_	_	Orchidaceae						
Albizia canescens	t	1	_	_	_	_	Cymbidium	f	2	_	_	_	_
Archidendropsis	ť						canaliculatum Dockrillia howmanii		3		1	1	1
basaltica	s	4	5	-	-	-	Dockrillia bowmanii Sarcochilus ceciliae	f (rf) f	5 1	-	1	1	1
Archidendropsis		•					Oxalidaceae	1	1	-	-	1	-
thozetiana	t	2	-	-	-	-	*Oxalia corniculata	f	1	_	1	_	_
Neptunia gracilis	f	1	9	1	-	-	Oxalis sp. indet.	f	13	2	-	-	-
Moraceae							Passifloraceae	1	15	-		-	-
Ficus obliqua	t (rf)	4	-	1	-	-	Passiflora aurantia	v	5	-	-	-	-
Ficus opposita	s	21	1	1	1	3			-				

	Life form	n Peaks	n Context	Fensham & Holman	Fensham's Dry RF	HERBRECS		Life form	n Peaks	n Context	Fensham & Holman	Fensham's Dry RF	HERBRECS
Pedaliaceae		-	Π				Dactyloctenium radulans	g	1	3	-	-	-
Josephinia eugeniae	f	-	2	-	-	-	Dichanthium			2			
Piperaceae							queenslandicum	g	-		-	-	-
Peperomia blanda var.	f	2	-	-	1	1	Dichanthium sericeum	g	9	16	1	-	2
floribunda Pittosporaceae							Dichanthium tenue	g	1 21	-	-	-	-
Bursaria incana	s	6	7	_	_	_	Digitaria breviglumis Digitaria brownii	g	6	1	- 1	-	2
Hymenosporum flavum	t (rf)	1	-	_	-	-	Digitaria diffusa	g g	1	-	-	-	1
Pittosporum spinescens	s	9	10	1	1	-	Digitaria divaricatissima	g	2	1	1	-	-
Plumbaginaceae							Digitaria minima	g	1	-	_	-	1
Plumbago zeylanica	f	14	-	-	-	-	Digitaria parviflora	g	1	-	-	-	-
Poaceae							Enneapogon gracilis	g	7	11	1	-	2
Alloteropsis cimicina	g	6	1	1	-	1	Enneapogon lindleyanus	g	22	17	1	-	1
Ancistrachne uncinulata	g	17	3	1	1	-	Enneapogon pallidus	g	2	-	-	-	-
Aristida benthamii var.	g	7	-	-	-	-	Enneapogon polyphyllus	g	5	5	-	-	1
benthamii		(1		1	Enteropogon acicularis	g	-	4	-	-	-
Aristida calycina	g	6 2	-	1	-	1	Enteropogon ramosus	g	5	6	-	-	-
Aristida holathera	g	2 1	-	-	-	1	Enteropogon unispiceus	g	1	-	-	-	-
Aristida ingrata Aristida jerichoensis	g	2	-	-	-	1	Entolasia stricta	g	1	-	-	-	-
Aristida latifolia	g g	3	15	- 1	-	-	Eragrostis brownii	g	1	-	-	-	-
Aristida lazaridis	g	4	4	1	_	1	Eragrostis elongata	g	5 1	-	1	-	1
Aristida leptopoda	g	2	7	1	-	-	Eragrostis lacunaria Eragrostis leptostachya	g	2	- 1	-	-	-
Aristida muricata	g	2	-	1	-	1	Eragrostis megalosperma	g g	6	3	-	-	-
Aristida personata	g	5	1	-	-	-	Eragrostis sororia	g	5	-	1	_	1
Aristida queenslandica	g	16	3	1	-	1	Eremochloa bimaculata	g	-	1	-	_	-
Aristida ramosa	g	14	13	1	-	1	Eriachne mucronata	g	18	1	1	-	2
Aristida spuria	g	3	-	1	-	1	Eriachne pallescens	g	1	-	-	-	-
Arundinella nepalensis	g	13	1	-	-	-	Eriochloa crebra	g	4	4	-	-	-
Astrebla elymoides	g	-	3	-	-	-	Eriochloa procera	g	8	6	1	-	1
Astrebla lappacea	g	1	3	-	-	1	Eriochloa	g	1	-	-	-	-
Bothriochloa bladhii	g	1	3	1	-	-	pseudoacrotricha Eulalia aurea	g	2	1	1	_	_
Bothriochloa decipiens var. cloncurrensis	g	1	1	-	-	-	Heteropogon contortus	g	22	21	1	_	_
Bothriochloa decipiens							Iseilema vaginiflorum	g	2	4	1	-	-
var. decipiens	g	3	-	1	-	1	Leptochloa decipiens	g	16	2	1	-	1
Bothriochloa							*Megathyrsus maximus	g	-	2	-	-	-
erianthoides	g	-	1	-	-	-	*Melinis repens	g	-	15	1	-	-
Bothriochloa ewartiana	g	8	17	1	_	-	Microlaena stipoides var.	a	2		1		1
*Bothriochloa pertusa	g	_	1	_	-	-	stipoides	g	2	-	1	-	1
Brachyachne convergens	g	-	3	-	-	-	*Moorochloa eruciformis	g	-	3	-	-	-
Chloris divaricata	g	2	1	1	-	1	Ophiuros exaltatus	g	-	1	-	-	-
Chloris ventricosa	g	2	4	-	-	-	Oplismenus aemulus	g	2	-	1	1	-
*Chloris virgata	g	-	2	-	-	-	Panicum decompositum	g	4	9	1	-	1
Chrysopogon fallax	g	3	-	1	-	-	Panicum effusum Panicum quaenelandicum	g	20 3	3 2	1	-	-
Cleistochloa subjuncea	g	17	1	-	-	-	Panicum queenslandicum	g	3	2	1	-	-
Cymbopogon bombycinus	g	18	3	-	-	-	Paspalidium albovillosum	g	6	-	-	-	-
Cymbopogon obtectus	g	3	-	1	-	2	Paspalidium caespitosum	g	1	3	-	-	-
Cymbopogon			n				Paspalidium constrictum	ь g	6	2	1	-	1
queenslandicus	g	25	3	1	-	1	Paspalidium distans	g	1	-	-	-	-
Cymbopogon refractus	g	8	1	1	-	-	Paspalidium globoideum	g	-	3	-	-	-

HERBRECS		Life form	n Peaks	n Context	Fensham & Holman	Fensham's Dry RF	
1	Oldenlandia	£	2		1		
-	mitracaomoidos	I	3	-	1	-	

	Life form	n Peaks	n Context	Fensham & Holman	Fensham's Dry RF	HERBRECS		Life form	n Peaks	n Context	Fensham & Holman	Fensham's Dry RF	HERBRECS
Paspalidium gracile	g	16	1	-	-	1	Oldenlandia	c	2				
*Pennisetum ciliare	g	-	18	-	-	-	mitrasacmoides	f	3	-	1	-	1
Perotis rara	g	4	1	-	-	-	Pavetta australiensis	s (rf)	3	-	-	1	-
Sarga leiocladum	g	3	1	1	-	-	Pogonolobus reticulatus	S	3	1	-	-	-
Setaria australiensis	g	1	-	-	-	-	Pomax umbellata	f	5	-	-	-	-
Setaria paspalidioides	g	1	-	-	-	-	Psychotria daphnoides	s (rf)	5	-	-	-	1
Setaria surgens	g	5	2	-	-	-	Psychotria daphnoides	s (rf)	5			1	
Sporobolus actinocladus	g	-	1	-	-	-	var. angustifolia	s (11)	5	-	-	1	-
Sporobolus caroli	g	-	3	-	-	-	Psydrax forsteri	s	3	-	1	-	2
Sporobolus elongatus	g	2	-	1	-	1	Psydrax johnsonii	S	23	4	-	-	2
Thellungia advena	g	1	5	-	-	-	Psydrax odorata	s	2	-	1	-	-
Themeda triandra	g	18	16	1	-	-	Psydrax oleifolia	s	6	5	-	1	-
Tragus australianus	g	5	8	1	-	-	Psydrax saligna	s	17	1	-	-	-
Triodia mitchellii	g	5	-	-	-	1	Spermacoce sp. indet.	f	15	6	1	-	1
Triodia pungens	g	10	1	-	-	-	Spermacoce brachystema	f	15	6	-	-	1
Tripogon loliiformis	g	4	-	1	-	-	Triflorensia ixoroides	s (rf)	4	-	-	-	1
Urochloa foliosa	g	2	-	1	-	1	Rutaceae						
Urochloa gilesii	g	2	-	-	-	1	Acronychia laevis	s (rf)	4	-	1	1	1
Urochloa holosericea	g	4	-	1	-	1	Flindersia dissosperma	s	-	2	-	-	-
*Urochloa mosambicensis	g	-	-	-	-	-	Geijera parviflora	s	8	7	-	-	-
*Urochloa panicoides	g	_	2	_	_	-	Geijera salicifolia	s (rf)	8	1	1	-	-
Urochloa pubigera	g	7	2	_	_	_	Murraya ovatifoliolata	s (rf)	4	-	-	-	1
Polygalaceae	8		-				Phebalium glandulosum	G	12		1		3
Polygala linariifolia	f	2	_	1	_	1	subsp. glandulosum	S	12	-	1	-	3
Polygala sp. (Emerald		_		-		-	Zieria aspalathoides	S	7	-	-	-	2
R.W.Johnson 1322)	f	-	2	-	-	-	Zieria cytisoides	S	3	-	-	-	2
Portulacaceae							Santalaceae						
Grahamia australiana	f	4	-	1	-	1	Exocarpos latifolius	S	3	1	1	-	-
Portulaca australis	f	1	-	-	-	1	Santalum lanceolatum	S	5	5	-	-	-
Portulaca bicolor	f	10	-	1	-	1	Sapindaceae						
Portulaca filifolia	f	1	-	1	-	-	Alectryon connatus	t (rf)	21	2	1	-	1
*Portulaca oleracea	f	-	9	-	-	-	Alectryon diversifolius	S	4	6	-	-	-
*Portulaca pilosa	f	-	-	-	-	-	Alectryon oleifolius	S	1	7	-	-	-
Proteaceae							Atalaya hemiglauca	t	7	17	-	-	-
Grevillea parallela	t	1	-	-	-	-	Cupaniopsis	t (rf)	13	1		1	1
Grevillea striata	t	3	6	-	-	-	anacardioides	t (11)	15	1		1	1
Hakea lorea	S	7	1	1	-	-	Dodonaea filifolia	s	10	-	-	-	1
Persoonia amaliae	S	1	1	-	-	1	Dodonaea lanceolata	s	14	_	_	-	-
Persoonia falcata	S	3	-	-	-	1	var. subsessilifolia	-					
Ranunculaceae							Dodonaea stenophylla	S	3	-	-	-	2
Clematis pickeringii	v	1	-	-	-	-	Dodonaea viscosa subsp.	s	13	8	1	-	-
Rhamnaceae							spatulata Elattostachys xylocarpa	t (rf)	1			1	_
Alphitonia excelsa	S	41	4	1	-	-		t (11)	1			1	
Ventilago viminalis	t	4	4	-	-	-	Sapotaceae						
Rubiaceae							Pouteria cotinifolia var.	s (rf)	4	-	1	1	-
Antirhea putaminosa	s (rf)	4	-	-	1	2	pubescens Serenhulariaceae						
Larsenaikia ochreata	S	3	2	-	-	-	Scrophulariaceae	r	2		1		1
Oldenlandia							Stemodia glabella Solanaceae	f	2	-	1	-	1
coerulescens	f	1	-	1	-	-	Solanaceae Datura leichhardtii	£		1			
Oldenlandia galioides	f	1	-	1	-	-		f f	2	1	-	-	- 1
2							Nicotiana forsteri	1	2	-	-	-	1

Tribulus micrococcus

f

1

2

- -

-

	⁺⊦ Life form	n Peaks	² n Context	Fensham & Holman	Fensham's Dry RF	HERBRECS		Life form	n Peaks	n Context	Fensham & Holman	Fensham's Dry RF	HERBRECS
Solanum ellipticum	f	19	2	1	-	1	Pteridophytes						
Solanum esuriale	f	1	-	-	-	-							
*Solanum lycopersicum	f	1					Adiantaceae	c					
Solanum opacum	f	1	-	-	-	1	Adiantum hispidulum	f	4	-	-	1	1
Solanum parvifolium	f	1	1	-	-	-	Cheilanthes distans	f	17	-	1	1	1
*Solanum seaforthianum	f	-	1	-	-	1	Cheilanthes sieberi and/or Cheilanthes	f	25		1		1
Stackhousiaceae							nudiuscula	1	23	-	1	-	1
Stackhousia intermedia	f	1	-	-	-	-	Doryopteris concolor	f	1	_	1	_	_
Sterculiaceae							Isoetaceae	1	1		1		
Brachychiton australis	t	25	4	1	1	1		0	•				
Brachychiton populneus	t	6	1	1	-	-	Isoetes muelleri	f	2	-	1	-	1
Brachychiton rupestris	t	4	3	1	1	-	Ophioglossaceae						
Keraudrenia lanceolata	s	1	-	-	-	-	Ophioglossum	c	1		1		
Melhania oblongifolia	f	12	15	-	-	-	gramineum	f	1	-	1	-	-
Seringia corollata	s	3	-	-	-	-	Ophioglossum	c	1				
Waltheria indica	f	9	6	-	-	-	lusitanicum	f	1	-	-	-	-
Tiliaceae							Polypodiaceae						
Corchorus trilocularis	f	3	6	-	_	-	Platycerium veitchii	f	3	-	-	1	-
Grewia latifolia	s	15	11	1	_	1	Pyrrosia rupestris	f (rf)	2	-	-	1	1
Ulmaceae	-			-		-		- ()	_			-	-
Celtis paniculata	t (rf)	8	_	_	1	_							
Trema tomentosa	s	16	_	_	_	_	Bryophytes						
Urticaceae	-												
							Ptychomitriaceae						
Dendrocnide photinophylla	t (rf)	1	-	-	1	-	Ptychomitrium australe	f	2	-	-	-	2
photinophylla B:		1			1								
Pipturus argenteus	s (rf)	1	-	-	1	-							
Verbenaceae	c	1											
Verbena macrostachya	f	1	-	-	-	-							
Violaceae	c	4				1							
Hybanthus enneaspermus	f	4	4	-	-	1							
Hybanthus stellarioides	f	2	-	1	-	1							
Vitaceae		0											
Cayratia clematidea	v	9	-	1	-	-							
Cissus oblonga	v (rf)	9	-	1	1	1							
Cissus opaca	v	13	1	1	1	1							
Cissus reniformis	v (rf)	2	-	-	-	-							
Xanthorrhoeaceae													
Xanthorrhoea johnsonii	s	14	-	-	-	-							
Zygophyllaceae													