# 28 years of vegetation change (1978–2006) in a calcareous coastal dune system

Claire Moxham<sup>A</sup>, Vivienne Turner<sup>A</sup>, Gidja Walker<sup>B</sup> and Imelda Douglas<sup>C</sup>

<sup>A</sup> The Arthur Rylah Institute for Environmental Research, Department of Sustainability and Environment,
123 Brown Street (P.O. Box 137), Heidelberg, Victoria 3084, AUSTRALIA. Ph: 03 9450 8702, Fax: 03 9450 8799.
<sup>B</sup> 393 Sandy Road, St Andrews Beach, Victoria 3941, AUSTRALIA.
<sup>C</sup>39 Wilkinson Street, Tootgarook, Victoria 3941, AUSTRALIA.
Corresponding author. Email: Claire.Moxham@dse.vic.gov.au

*Abstract:* Changes in vegetation structure and composition over a 28 year period (1978–2006) following removal of human-induced disturbances, were examined in a calcareous coastal dune system in Point Nepean National Park (38° 19'S, 144° 41'E) in south-eastern Victoria, Australia. In the early 1980s human habitation of Point Nepean was abandoned and disturbance regimes such as burning, slashing and land clearing were altered or removed, providing an opportunity to study the recovery of disturbed coastal vegetation. Broad-scale and community-level vegetation changes were assessed by comparing quadrat and GIS mapping data from 1978 with data collected in 2006. Results indicate a change in broad vegetation patterns; shrubland vegetation has replaced hind dune grasslands and disturbed areas and there has been a decrease in exposed coastal areas (such as blowouts, dunes and cliffs), and an increase in woody native species and highly invasive woody weeds. The changes highlight the importance of incorporating vegetation states in planning management actions in dynamic coastal vegetation.

Key words: invasion, coastal woodlands, disturbance, woody weeds, Nepean Peninsula

Cunninghamia (2010) 11(4): 445-456

# Introduction

Woody plant invasion is a widespread phenomenon in Australia (e.g. Bennett 1994, Costello et al. 2000, Lunt et al. 2010) and overseas (van der Maarel et al. 1985, McMahon et al. 1996, Zbigniew and Stefania 2007). Invasion can be triggered by changes in land management, in particular reductions in the frequency or intensity of disturbance (Bennett 1994, Costello et al. 2000). In many Australian temperate coastal ecosystems, exclusion of post-European disturbances (e.g. livestock grazing, clearing) in the second half of the 20th century has been an intentional management action to facilitate vegetation recovery. Classical theories of vegetation succession underlie this management approach. While re-establishment of woody plant species in previously cleared coastal dune ecosystems has been documented (Burrell 1981, Molnar et al. 1989, Bennett 1994, Costello et al. 2000), there is little data to support the assumption that directional succession toward the pre-European vegetation communities is occurring. Change or alteration of disturbance regimes in coastal systems often increases the proportional representation of woody species (Burrell

1981, Weiss and Noble 1984, Molnar *et al.* 1989, Bennett 1994, Costello *et al.* 2000), however, these increases are often within communities in which they were previously absent or rare (Moxham *et al.* 2009*a*). General observations of increasing woody plant cover may also ignore on-going declines in previously abundant woody plant species (e.g. *Banksia integrifolia*).

Classical studies of coastal dune systems highlight the role of salt, wind, topography, climate, rate of erosion and deposition of sand, and soil composition in determining zonal patterns of vegetation (Patton 1934, Lewis 1982). The influence of these factors varies with distance from the seaward side (Patton 1934). Within vegetation zones, as successional phases in the dune system occur, organic matter accumulates and soil acidification takes place, increasing the amount of available phosphorus, the presence of sodium in the soil and the soil pH decreases (Patton 1934, Karle *et al.* 2004), facilitating establishment of the taller long-lived woody vegetation in this more protected soil rich environment. Based on these assumptions Burrell (1981) simplifies southern Australian coastal transitions into five dominant phases and zones: (1) strand plants, (2) dune grasses and sand binding species on

the foredunes, (3) hind dune communities of (3A) closedscrub graduating into (3B) low closed-forest up to 10 m high, and (4) low-open forest to low woodland (with or without *Eucalyptus* species).

European disturbance of coastal ecosystems of southeastern Australia in the 19th and 20th centuries resulted in the removal of the taller woody plant species (e.g. species of Allocasuarina, Acacia, Eucalyptus and Banksia) particularly in hind dunes supporting phases (3) to (4); leading to invasion by Leptospermum laevigatum and Acacia sophorae (Coast Wattle) scrub in some instances (Burrell 1981, Weiss and Noble 1984, Molnar et al. 1989, Bennett 1994, Costello et al. 2000, Moxham et al. 2009a, Lunt et al. 2010). Disturbance regimes, such as fire, that regulate ecological dynamics were altered; grazing by native herbivores was replaced by more intense domestic livestock grazing regimes (Moxham et al. 2009a). A key question is whether removal of recent human disturbance in these hind dune ecosystems results in the vegetation reverting to the patterns expected under the classical model of dune vegetation transition or does it tend towards novel vegetation types?

This study examines changes in vegetation structure and composition in a calcareous coastal dune system on Point Nepean, Victoria, over a 28 year period (1978–2006). The area has had a varied history of management, since European settlement in 1835 including military occupation and has been managed as a National Park since 1988, when direct human disturbance was removed (McGregor & Johnstone 1987, Moxham *et al.* 2009*a*). The vegetation was surveyed in January 1978 and re-surveyed in 2006, and the two datasets examined for patterns of vegetation change.

### Methods

#### Site description

Point Nepean National Park (38º 19'S, 144º 41'E) (575 ha in area) is on the southern tip of the Nepean Peninsula, approximately 60 km south of Melbourne in southern Victoria, Australia. It is bordered by the high tide mark to the north, south and west and landlocked on the east. The park has a maritime climate of hot summers (daily average 12 - $25^{\circ}$ C) and mild wet winters (daily average  $6.5 - 13^{\circ}$ C) with a mean annual rainfall of 736 mm (Mornington station 086079, Australian Bureau of Meteorology 2006). The geology of the region dates from the Pleistocene epoch, with the southern peninsula composed of calcareous sands and dune limestone (Bird 1975; McGregor & Johnstone 1987; Oates & Taranto 2001). The inland study area is dominated by the Tertiary dune system, which is characterised by circular topographic features including moderate to steep slopes to an elevation of 54 m (a.s.l.) interspersed with flats and depressions to 10 m (a.s.l.) (McGregor & Johnstone 1987).

# Historical vegetation structure and disturbance history of the Nepean Peninsula

At the time of European settlement much of the hinterland of the Nepean Peninsula was covered by open, grassy woodlands dominated by *Allocasuarina verticillata* (Drooping Sheoak)., *Melaleuca lanceolata* subsp. *lanceolata, Banksia integrifolia* subsp. *integrifolia* and *Acacia* species, along with a range of other species (Moxham *et al.* 2009*a*). Depending on topography and environmental influences some areas supported shrublands, forests, grasslands and wetlands. There were bare areas of sand, eroding cliffs, stunted vegetation dominated by low shrubs and tussock grasslands along the coastline. On the beaches *Spinifex sericeus* (Hairy Spinifex) grasslands occurred in a narrow band and sometimes shrublands of *Atriplex cinerea* (Coast Saltbush).

Prior to European settlement the Boonwurrung (Bunurong) people occupied and continually utilised the Nepean Peninsula (Spillane 1971, O'Neill 1988), influencing disturbance regimes such as fire and probable native herbivore grazing. Settlement of the area by Europeans in 1835 marked a dramatic and rapid change to new disturbance regimes, including vegetation clearance, which has shaped the vegetation associations evident today (see Moxham *et al.* 2009*a*).

The first squatting licences at Point Nepean were established in 1835 (Power et al. 1985) and preliminary land clearing was undertaken for pastoral runs. By the 1840s, timber harvesting and lime-burning were also taking place (Harrington 2000). Allocasuarina verticillata was the most useful timber species for early settlers as eucalypt species were apparently absent (Calder 1975, Moxham et al. 2009a). Lime-burners targeted Allocasuarina verticillata and possibly Acacia uncifolia for fuel for the kilns. The process of extracting lime from the dunes required the removal of all vegetation, disturbing the soil surface (Calder 1975). Wattles and Leptospermum laevigatum regenerated following these disturbances and mature wattles were stripped of their bark, which was sent to the tanneries (Calder 1972, Searle 1991). Timber was also harvested to fuel Melbourne's bakeries during the 1850s and was so scarce by 1853 that the government halted the removal of timber unless required for lime-burning (O'Neill 1988). In 1852 a quarantine station was established at Point Nepean and from 1882 to 1986 the area was used for defence force activities and training, increasing human activities and bringing novel disturbances such as bombing, the establishment of infrastructure, and mowing and slashing. Lime-burning ceased by the 1920s in the area (Hollinshed 1982). In 1988 Point Nepean became a National Park with restricted public access due to unexploded ordnance, the legacy of defence activities. Management of the vegetation also changed at this time; most of the infrastructure (tracks, buildings and cleared areas) were abandoned and some of the slashing/mowing and burning regimes ceased. Thus all vegetation on the Nepean Peninsula may be considered secondary or tertiary regeneration/regrowth following

human-induced disturbances (Calder 1975). In the last 20 years there has been tenfold increase in human visitation from approximately 5,000 to 50,000 per annum in the public access area of the park (Parks Victoria 2004).

#### 1978 sampling

In January 1978, 41 (25 m x 25 m) quadrats in selected vegetation types were sampled. In each quadrat, canopy height and projective foliage cover were recorded according to Specht (1970). Species cover/abundance was estimated using the Bridgewater scale (1971). Various environmental characteristics were recorded including landform, soil type, aspect, and any evidence of disturbance and erosion. Plots were staked in one corner and locations marked on the final vegetation map. Based on the quadrat data, field reconnaissance, aerial photography and topographic maps (1:4,800) Parr-Smith and Smith (1978) developed a map of vegetation structural formations and vegetation complexes. The complexes were three broad groups each sharing generic vegetation and environmental characteristics: (1) 'Coastal vegetation' of the foredunes, cliffs and beaches; (2) 'Scrub' vegetation of the hind dunes, and (3) areas 'Disturbed' by human activities. They also categorised the vegetation using the vegetation structural classifications of Specht and Specht (1999).

### 2006 sampling

In spring 2006, 62 (10 m x 10 m) quadrats were sampled. The 41 1978 plots were relocated as accurately as possible in each vegetation type though some were not able to be relocated and were substituted by quadrats placed in the general vicinity. An extra 21 quadrats were also sampled. A stratified-random point generator in GIS (Arcview Version 3.2) was used to direct quadrat positioning, with a minimum of three replicates per vegetation type. The smaller quadrat size enabled this dataset to be combined with a larger statewide data set. Some vegetation types were sampled with up to five quadrats to capture the structural variation of vegetation in the landscape. In each quadrat the following characteristics were recorded: GPS location, aspect, altitude, landscape position, evidence of disturbances, height (m) of dominant canopy species, percent live foliage cover of canopy trees, mid-storey trees, shrubs, perennial grasses, perennial forbs and weeds. The percent cover of litter, bare ground and moss was also recorded along with the length of logs > 100 mm diameter and branches < 100 mm diameter, and the presence or absence of bryophytes. All vascular plant species were identified and their percent cover recorded using a modified Braun-Blanquet scale as per Ough (2001). Plant taxonomy followed Walsh and Stajsic (2007) and structural types were determined according to Specht and Specht (1999).

The smaller quadrats sampled in 2006 compared to 1978 is likely to influence estimates of abundance and frequency of species encountered. Rare or infrequent species are less likely to be encountered in the smaller quadrats due to a

smaller total survey area (2.56 ha in 1978, 0.61 ha in 2006). In considering differences in individual species frequencies between the two studies, these differences in sampling area should be taken into consideration.

## Vegetation mapping

Current (2006) vegetation was mapped using GIS layers obtained from the Victorian Department of Sustainability and Environment Corporate Geospatial Data Library. These included aerial photography (Melbourne 2005 image), topography and extant Ecological Vegetation Classes (EVC, Oates & Taranto 2001). The Ecological Vegetation Class (EVC) is a classification system higher than the floristic community level (Parkes *et al.* 2003) and was the main vegetation unit used in the collection of data in 2006. The EVC is defined by both floristic and structural attributes, as well as ecological processes that may be characteristic of its environment (Woodgate *et al.* 1996). For comparison with the 1978 data set, the structural types in each EVC were classified according to the system of Specht and Specht (1999) and assigned to a structural formation or a vegetation complex.

The Parr-Smith and Smith (1978) vegetation map was digitised and geo-rectified. The 1978 map and extant EVC maps were then combined to produce a rough layer of vegetation types to stratify the landscape for the field survey. EVC boundaries were refined during this study using aerial photography and the new quadrat data collected in each vegetation type. This was then digitised to produce a final layer of vegetation types.

The overall changes in the area (ha) covered by the different vegetation groups are represented graphically. Differences in species and lifeform frequency between 1978 and 2006 were compared by the non-parametric Wilcoxon signed-rank pairs test, as normality could not be improved (Kent & Coker 1992).

# Results

### Vegetation description - 2006

Detailed descriptions of the vegetation, associated structural attributes, landscape position and characteristic species (following Oates & Taranto 2001, Moxham *et. al.* 2009*a*) described in the 2006 survey are provided below (also see Table 1).

**Coastal Alkaline Scrub** (EVC 858) dominates the hind dune system (scrub complex). Variable in structure ranging from a woodland or shrubland to closed scrub. Dominant canopy species include *Leptospermum laevigatum* (Coast Tea-tree), *Melaleuca lanceolata* subsp. *lanceolata* (Moonah), *Leucopogon parviflorus* (Coast Beard-heath) and *Allocasuarina verticillata* (Drooping She-oak) (Oates & Taranto 2001). Coastal Moonah Woodland (listed as threatened under the *Victorian Flora and Fauna Guarantee Act* 1988) is one of several floristic communities belonging to this EVC (DSE 2002, Moxham *et. al.* 2009*b*); the study area contains the largest continuous stand of this community in the region.

On the hind dune swales and flats occurs an un-resolved unit (referred to as **Calcareous Swale Grassland** (EVC 309)). The grassy ground layer is dominated by *Poa labillardieri* (Common Tussock-grass) and the canopy, when present, is composed of *Banksia integrifolia* subsp. *integrifolia* (Coast Banksia).

In exposed situations on upper slopes and crests of secondary dunes along the southern coastline, **Coastal Dune Scrub** (EVC 160) forms a low closed shrubland. It is dominated by *Acacia longifolia* var. *sophorae* (Coast Wattle), *Leptospermum laevigatum* (Coast Tea-tree) and sometimes, by stunted *Melaleuca lanceolata* subsp. *lanceolata* (Moonah). In the coastal complex, on the exposed primary dunes and headlands **Coastal Headland Scrub** (EVC 161) and **Sprayzone Coastal Shrubland** (EVC 876) form wind-pruned shrublands. Dominant species include *Correa alba* (Coast Correa) and *Leucophyta brownii* (Cushion Bush). **Coastal Tussock Grassland** (EVC 163) also occurs on the exposed cliffs with the grass *Austrostipa stipoides* (Prickly Speargrass) prominent. **Coastal Dune Grassland** (EVC 879) is found on the siliceous sandy beaches of the more protected Bay side. It is dominated by *Spinifex sericeus* (Hairy Spinifex). **Berm Grassy Shrubland** (EVC 311) occurs on sand deposits formed by low wave action on the sheltered bay beaches. It is composed of low succulent shrubs such as *Atriplex cinerea* (Coast Saltbush), over a ground layer of grasses and herbs.

Table 1. Alignment of the vegetation classifications at Point Nepean used by Parr-Smith and Smith (1978), the Vegetation Complexes and Vegetation structural formations (as per Parr-Smith and Smith 1978), with Ecological Vegetation Classes, landscape positions and dominant characteristic species (Parr-Smith & Smith 1978, Oates & Taranto 2001)

Vegetation complex	Vegetation structural formation	Ecological vegetation class (EVC)	Landscape position	Dominant characteristic species
Coastal complex (3)	Grassland (2b)	Coastal tussock grassland (163)	Exposed coastal cliffs	Austrostipa stipoides
	Coastal scrub (3a)	Coastal dune scrub (160)	Exposed crests & slopes of secondary dunes	Leucopogon parviflorus, Acacia longifolia var. sophorae, Leptospermum laevigatum, Melaleuca lanceolata subsp. lanceolata
	Heath (3b)	Coastal headland scrub (161)	Exposed parts of the coast	Leptospermum laevigatum, Leucopogon parviflorus, Pimelea serpyllifolia subsp. serpyllifolia, Correa alba, Leucophyta brownii
	Coastal cliffs (3c)	Spray-zone coastal shrubland (876)	Exposed parts of the coast	As Above
	Fore dune (3d)	Berm grassy shrubland (311)	Fore dune	Atriplex cinerea
	Fore dune (3d)	Coastal dune grassland (879)	Fore dune:	Spinifex sericeus, Ammophila arenaria, Cakile maritima
	Beach/ cliff/ blowout (3d–g)	Beach/cliff (999)	Beach, Cliff, Blowout	N/A
Disturbed complex (2)	Scrub grassland (2a)	Disturbed and exotic vegetation (998)	All	Dominated by exotic species (namely Stenotaphrum secundatum and Polygala myrtifolia var. myrtifolia) and/ or Leptospermum laevigatum, Melaleuca lanceolata subsp. lanceolata, Poa labillardierei, Lepidosperma gladiatum
	Denuded (2c)	Disturbed areas/ infrastructure (997)	All	N/A
Scrub complex (1)	Scrub complex (1)	Coastal alkaline scrub (858)	Sheltered secondary dunes & hind dunes	Leptospermum laevigatum, Melaleuca lanceolata subsp. lanceolata, Leucopogon parviflorus, Acacia uncifolia, Allocasuarina verticillata, Bursaria spinosa subsp. macrophylla, Hibbertia sericea, Adriana quadripartita, Poa labillardierei, Pimelea serpyllifolia subsp. serpyllifolia, Rhagodia candolleana subsp. candolleana, Alyxia buxifolia, Tetragonia implexicoma, Dichondra repens, Swainsona lessertiifolia
	Grassland (2b)	Calcareous swale grassland (309)	Swales & flats of hind dunes	Poa labillardieri

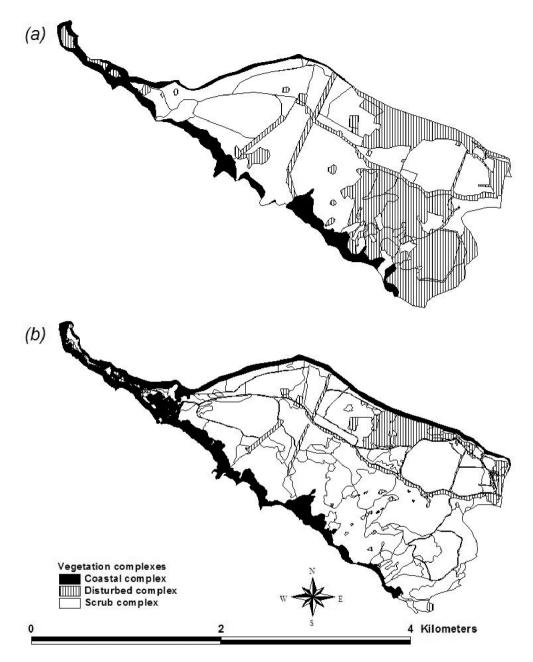
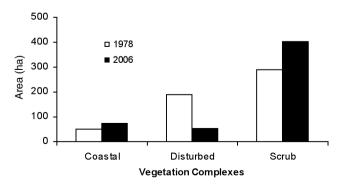


Fig. 1. The study area at Point Nepean, displaying broad vegetation groups (Vegetation Complexes) in (a) 1978 and (b) 2006.



**Fig. 2**. Total area (ha) of broad vegetation complexes (coastal, disturbed and scrub) at Point Nepean in 1978 and 2006.

# Table 2. Results of the Wilcoxon matched-pairs test (two sided). Significant results (P 0.001) are mark with an $\ast$

Lifeform	<i>P</i> -value	Sample size		
Total	0.001*	173		
Native	0.001*	107		
Exotic	0.001*	66		
Small trees	0.018*	10		
Shrubs	0.068	27		
Herbs	0.001*	90		
Grasses	0.001*	46		

Table 3. Percent frequency of species recorded in vegetation in Point Nepean National Park in 1978 (41 quadrats) and 2006 (62 quadrats). Species are listed in lifeform groups. Frequency is estimated using presence data where frequency is defined as the number of occurrences divided by the total number of quadrats sampled for that year). \* Denotes exotic species.

	1978	2006		1978	2006		1978	2006
Small trees								
Acacia longifolia subsp.	0	3	Cassytha pubescens s.s.	7	2	* Petrorhagia sp.	0	2
sophorae			Clematis microphylla	46	60	*Plantago lanceolata	0	3
Acacia mearnsii	0	5	Comesperma volubile	10	6	*Polycarpon tetraphyllum	0	2
Acacia uncifolia	12	47	Convolvulus erubescens ssp. agg.	0	24	*Romulea sp. *Senecio elegans	$\begin{array}{c} 0\\ 20 \end{array}$	2 11
Allocasuarina verticillata	0 0	2 13	<i>Corybas</i> sp.	0	5	*Sherardia arvensis	0	2
Banksia integrifolia subsp. integrifolia	0	15	Crassula peduncularis	0	3	*Silene nocturna	ŏ	13
Bursaria spinosa subsp.	0	2	Crassula sieberiana	ŏ	15	*Silene vulgaris	0	2
spinosa	0	2	Cynoglossum australe	0	19	*Sonchus oleraceus	7	10
Leptospermum laevigatum	54	77	Cyrtostylis sp.	0	2	*Stellaria angustifolia	0	2
Leucopogon parviflorus	54	65	Daucus glochidiatus Dichondra repens	7 51	45 63	*Trifolium dubium *Vinca major	0	3 2
Melaleuca lanceolata subsp.	41	35	Dipogon lignosus	0	2	0	0	2
lanceolata	0	0	Disphyma crassifolium subsp.	ŏ	$\frac{2}{2}$	Grasses and sedges		
Pittosporum undulatam	0	8	clavellatum			Austrodanthonia caespitosa	0	2
Shrubs			Euchiton sp.	0	2	Austrodanthonia sp.	0	61
			Galium sp.	10	16	Austrostipa flavescens	24 10	58 5
Adriana quadripartita	5	2	Helichrysum leucopsideum Hydrocotyle laxiflora	7 7	3 40	Austrostipa stipoides Carex breviculmis	10	21
Alyxia buxifolia	10	44 6	Kennedia prostrata	5	40 10	Cynodon dactylon	5	0
Atriplex cinerea Cakile maritima subsp.	15 5	5	Lagenophora stipitata	27	19	Dichelachne crinita	7	5
maritima	5	5	Luzula sp.	0	2	Diplotaxis tenuifolia	0	5
Correa alba	10	11	Microtis sp.	0	2	Distichlis distichophylla	0	3
Correa reflexa	0	3	Oxalis sp.	5	21	Elymus scaber	15 20	19 29
Dodonaea viscosa subsp.	0	3	Ozothamnus turbinatus Parietaria debilis	0 0	3 5	Ficinia nodosa Lachnagrostis billardierei s.l.	20 24	29
spatulata	~	24	Pelargonium australe	2	2	Lepidosperma gladiatum	$\frac{2}{32}$	58
Hibbertia sericea s.l. Leucophyta brownii	5 17	26 10	Pterostylis cucullata	ō	2 2 2	Lomandra longifolia	0	6
Muehlenbeckia adpressa	7	3	Sarcocornia sp	0	2	Poa ensiformis	0	5
Olearia axillaris	12	29	Scaevola albida	0	8	Poa labillardierei	56	61
Olearia glutinosa	7	3	Senecio odoratus var. odoratus	27	56	Poa labillardierei var. labillardierei	0	3
Olearia sp. 2	0	2	Senecio sp. Senecio spathulatus	5 0	2 8	Poa morrisii	0	2
<i>Pimelea serpyllifolia</i> subsp.	68	52	Stackhousia monogyna	0	2	Poa poiformis	27	5
serpyllifolia	15	15	Swainsona lessertiifolia	39	58	Poa poiformis var. ramifer	0	15
<i>Pomaderris paniculosa</i> subsp. <i>paralia</i>	15	15	Thinopyrum junceiforme	12	16	Poa rodwayi	0	5
Pultenaea canaliculata	0	2	Threlkeldia diffusa	15	24	Poa sp.	0	2
Pultenaea tenuifolia	Ő	13	Thuidiopsis furfurosa Viola hederacea	0 0	16 6	Schoenus nitens Spinifex sericeus	20 10	3 6
Rhagodia candolleana subsp.	54	60	Viola nederaced Viola sp.	0	2	Themeda triandra	0	6
candolleana		10	Wurmbea latifolia	Ő	11	*Aira sp.	34	52
Tetragonia implexicoma Tetragonia tetragonioides	54 0	42 2	Zygophyllum billardierei	5	10	*Ammophila arenaria	10	5
*Chrysanthemoides monilifera	0	19	*Anagallis arvensis	24	21	*Avena sp.	0	11
* <i>Conyza</i> sp.	ŏ	15	*Anchusa arvensis	$0 \\ 12$	3 48	*Briza minor *Bromus diandrus	$\begin{array}{c} 0\\ 7\end{array}$	10 10
*Coprosma repens	0	2	*Asparagus asparagoides *Asparagus scandens	0	48	*Bromus hordeaceus subsp.	ó	2
*Lycium ferocissimum	0	2	* <i>Cakile</i> sp	Ő	5	hordeaceus	0	-
*Myoporum insulare *Polyogla mystifolia yor	2 22	6 63	*Carduus tenuiflorus	0	2	*Bromus sp	0	10
*Polygala myrtifolia var. myrtifolia	22	03	*Centaurium sp.	0	29	*Catapodium rigidum	29	53
*Rhamnus alaternus	0	37	*Cerastium glomeratum	17	6	*Ehrharta longiflora *Ehrharta erecta var. erecta	0 0	8 18
	0	51	*Cerastium sp. *Cirsium vulgare	$\begin{array}{c} 0\\ 0\end{array}$	34 3	*Holcus lanatus	0	2
Woody parasites			*Dolichos lignosus	5	0	*Lagurus ovatus	41	39
Amyema miquelii	0	5	*Euphorbia peplus	Ő	5	*Pennisetum clandestinum	0	3
Amyema pendula	0	5	*Fumaria muralis subsp.	0	2	*Phalaris sp.	0	3
Amyema preissii	0	10	muralis	0	22	*Psilurus incurvus *Rostraria crista	0 0	5 27
Herbs			*Hypochoeris glabra	0	23	*Sporobolus africanus	0	11
	0	25	*Hypochoeris radicata *Hypoxis glabella	12 0	6 2	*Stenotaphrum secundatum	10	13
Dianella brevicaulis Dianella revoluta s.l.	0 7	35 3	*Leontodon taraxacoides	0		*Vulpia ciliata	7	0
Acaena novae-zelandiae	0	5 5	* <i>Lotus</i> sp.	Õ	2	*Vuĺpia myuros	17	56
Actites megalocarpa	0	11	*Malva dendromorpha	0	3 2 2 2 2 3			
Ajuga australis	0	10	*Malva sp.	0	2			
Apalochlamys spectabilis	7	0	*Medicago sp. *Melilatus indiaus	0 0	2			
Apium prostratum subsp.	7	11	*Melilotus indicus *Minuartia mediterranea	0	3 24			
prostratum Caladonia latifolia	0	5	*Orobanche minor	0	5			
Caladenia latifolia Carpobrotus rosii	0 27	5 15	*Parapholis incurva	0	2			
Carpooroius rosti	21	15	*Petrorhagia dubia	0	5			

#### Vegetation description – 1978

Parr-Smith and Smith (1978) describe the hinterland vegetation of Point Nepean as predominately dune 'Scrub' dominated by *Leptospermum laevigatum* and *Melaleuca lanceolata* subsp. *lanceolata* (Table 1). The dune 'Scrub' is interlaced with areas of *Poa labillardierei* grasslands and exotic grasslands, as a result of vegetation clearance. Different vegetation sub-units occur in the dune 'Scrub' as fine scale mosaics, with subtle changes in species dominance and structural characteristics ranging from shrublands

through to woodlands and low open forests. In the 'Coastal' complex wind-pruned heath communities composed of *Leucophyta brownie* and *Correa alba* occur on exposed coastal areas; interlaced with coastal cliff communities of *Austrostipa stipoides* grasslands. With wind-pruned heaths of *Leptospermum laevigatum, Leucopogon parviflorus* and *Pimelea serpyllifolia* occur on the dunes. On the protected bay-side dunes a coastal scrub dominated by *Leucopogon parviflorus* occurs. In some places on the protected foredunes *Spinifex sericeus* grasslands *and Atriplex cinerea* shrublands occur.

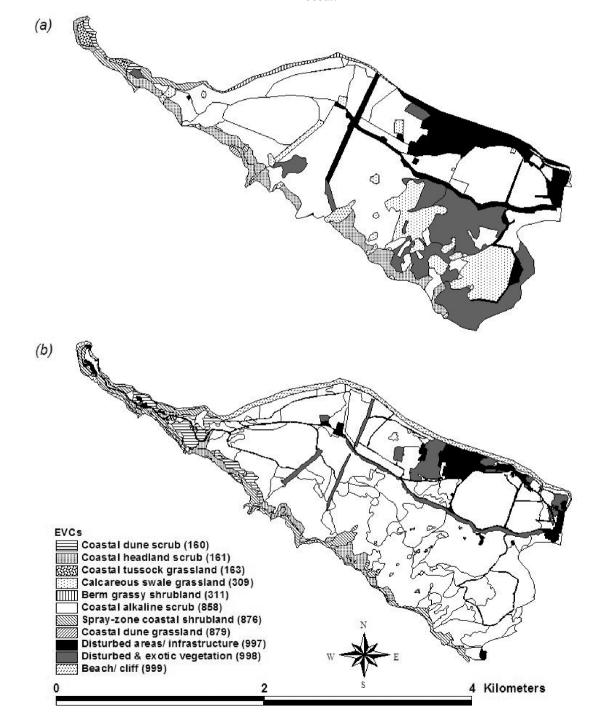
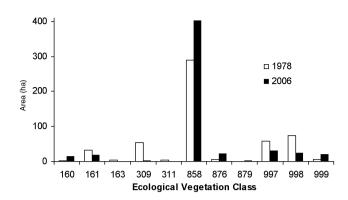


Fig. 3. The study area at Point Nepean, displaying Ecological Vegetation Classes (EVCs) in (a) 1978 and (b) 2006.



**Fig. 4.** Total area (ha) of Ecological Vegetation Classes in 1978 and 2006 at Point Nepean. Coastal Dune Scrub (160), Coastal Headland Scrub (161), Coastal Tussock Grassland (163), Calcareous Swale Grassland (309), Berm Grassy Shrubland (311), Coastal Alkaline Scrub (858), Spray-zone Coastal Shrubland (876), Coastal Dune Grassland (879), Disturbed Areas including infrastructure (997), Disturbed and Exotic Vegetation (998) and Beach/cliff/blowout (999).

#### Changes in vegetation structure between 1978 and 2006.

The majority of vegetation change at Point Nepean since 1978 has occurred in the hind dune system. Between 1978 and 2006 the area of disturbed vegetation and ruined infrastructure decreased by 135 ha (25%) as a result of increases in the area of scrub complex (55% increase, 113 ha) and a slight increase in the coastal complex (4% increase, 22 ha) (Table 1, Figs. 1 and 2).

The Ecological Vegetation Class Coastal Alkaline Scrub (EVC 858) covered the majority of the park in both 1978 and 2006 and increased by 21% (112 ha) between 1978 and 2006 (Figs. 3 and 4). The observed increase was due to invasion by woody species such as *Leptospermum laevigatum*, into

grassland areas within the hind dune system. Spray-zone Coastal Shrubland (EVC 876) and Coastal Dune Scrub (EVC 160) also increased between 1978 and 2006 but Grassy vegetation (Coastal Tussock Grassland EVC 163 and Calcareous Swale Grassland EVC 309) was almost absent in 2006 largely due to replacement by Coastal Alkaline Scrub. These changes are reflected in the vegetation structural formations, devised by Parr-Smith and Smith (1978), with an increase in shrubland associations (Fig. 5) and a decrease in grasslands and the shrubland/grassland interface by 2006.

#### Floristic changes

Despite a much smaller total sampling area, 168 plant species were recorded in the 2006 quadrats compared to 135 in 1978. A total of 273 species (157 native, 116 exotic) were recorded throughout the survey area in 2006 i.e. in quadrats and observed (63% of species recorded in the 2006 quadrats were native compared with 54% in 1978). Exotic species recorded in the quadrats slightly increased from 62 in 1978 to 65 in 2006.

The frequency of several native woody species increased between 1978 and 2006, including *Leptospermum laevigatum*, *Acacia uncifolia* and *Alyxia buxifolia* (Sea Box) (Tables 2 and 3, Fig. 6). Exotic species that have increased include grasses and herbaceous species such as *Aira sp.*, *Asparagus asparagoides* (Bridal Creeper), *Catapodium rigidum* (Fern Grass), and the highly invasive woody weeds *Polygala myrtifolia* var. *myrtifolia* (Myrtle-leaf Milkwort), *Chrysanthemoides monilifera* (Boneseed) and *Rhamnus alaternus* (Italian Boxthorn). This generic increase in woody invasive species occurred predominately in the hind dune system.

#### Changes in the hind dunes species

A number of characteristic native species of the hind dune scrub complex (see Table 1) changed in frequency. There were increases in the groundlayer species *Swainsona lessertiifolia* (Coast Swainson-pea), *Dichondra repens* 

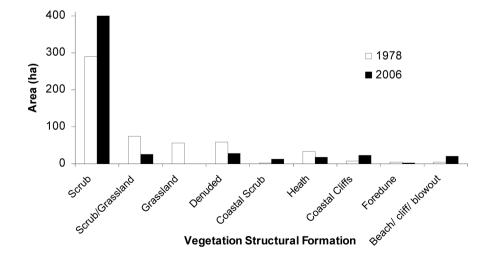
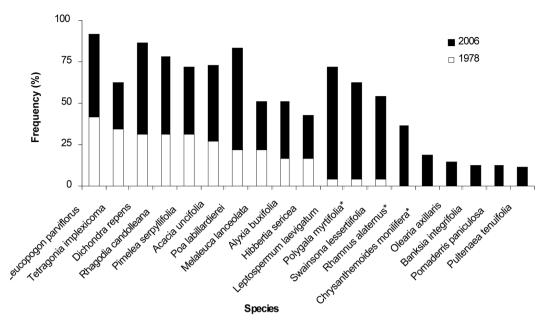


Fig. 5. Total area (ha) of vegetation structural formations (Parr-Smith & Smith 1978) in 1978 and 2006 at Point Nepean.



**Fig.6.** Percent frequency (stacked) of characteristic native species and dominant woody species recorded in vegetation quadrats, in the hind dune shrubland associations (i.e. Coastal Alkaline Scrub/Scrub complex) in 1978 and 2006 at Point Nepean. Characteristic species as per Parr-Smith & Smith (1978) and Oates & Taranto (2001).

(Kidney Weed), Rhagodia candolleana subsp. candolleana (Sea-berry Saltbush) and interestingly Poa labillardieri and the native woody species Leptospermum laevigatum and Acacia uncifolia (Fig. 6). In 1978 the dominant woody species of the hind dune system were Melaleuca lanceolata subsp. lanceolata, Leucopogon parviflorus, Pimelea serpyllifolia subsp. serpyllifolia (Thyme Rice-flower) and Acacia uncifolia (Fig. 6). While Melaleuca lanceolata subsp. lanceolata, Acacia uncifolia, Leucopogon parviflorus and Pimelea serpyllifolia subsp. serpyllifolia were still prevalent in 2006, particularly in least disturbed areas where they formed low woodlands, Leptospermum laevigatum and the exotic *Polygala myrtifolia* var. *myrtifolia* also occurred at a high frequency. The exotic woody species Rhamnus alaternus and Chrysanthemoides monilifera were also more widespread in the hind dune system in 2006 (Fig. 6).

#### Discussion

In the 28 years between 1978 and 2006 broad scale changes in the vegetation of Point Nepean have occurred. The coastal vegetation of the foredunes, cliffs and blowouts has increased slightly, perhaps indicating primary succession, and secondary succession of disturbed areas, but the major change has been the widespread shrubland invasion of the hind dune system. This change is predominately reflected in the invasion of taller woody species into native and exotic grasslands and disturbed areas. Invasive woody species include both native species characteristic of this zone and exotic woody species that have increased in areas that were previously, grasslands, disturbed vegetation or ruined/ abandoned infrastructure.

The removal of disturbance regimes such as burning and grazing have been frequently reported to trigger the invasion of woody species (Kirkpatrick 1975, van der Maarel *et al.* 1985, Molnar *et al.* 1989, Offor 1990, Bennett 1994, McMahon *et al.* 1996, Lunt 1998, Costello *et al.* 2000, Zbigniew and Stefania 2007), and our study supports this. Native woody species (e.g. *Alyxia buxifolia*) increased on the more exposed hind dunes, and *Leptospermum laevigatum* increased in abundance to form shrublands on the protected hind dune system. Exotic woody invasive species such as *Polygala myrtifolia* var. *myrtifolia* have also increased in these systems, particularly in the hind dune and the area covered by grasslands (Parr-Smith & Smith 1978) has declined.

Bennett (1994) studied changes in coastal vegetation at Wilsons Promontory south-east of Point Nepean over a 50 year period and highlighted the expansion of *Leptospermum laevigatum* into both coastal secondary grasslands and *Banksia* woodlands. This expansion coincided with changes in human-induced disturbance regimes, the halting of burning, removal of cattle and an increase in grazing pressure by kangaroos and rabbits. This change in grazing regime led to an increase in woody species encroachment due to cessation of cattle browsing on shrubs and the creation of bare ground for seedling establishment (Bennett 1994). At Point Nepean grazing is low due to the exclusion of exotic herbivores (as much as reasonably practicable) and lack of native herbivores in the park. The major changes in disturbance regimes in recent years have been (1) the change in burning and slashing/mowing regimes in some locations, (2) the removal of human disturbances brought about by the halting of defence activities and (3) the increase in human traffic in some areas of the park. As neither domestic stock nor large native herbivores have used the area since the late 1800s (O'Neill 1988) it is likely that the change in burning, slashing/mowing regimes and other human activities that have occurred in different areas of the park underlie the recent expansion of woody species. Conversely, the process of invasion by woody species may have begun at a much earlier stage. There is anecdotal historical information suggesting invasion by *Leptospermum laevigatum* began much earlier and the beginning of it may well date back to the late 19<sup>th</sup> century (Moxham *et al.* 2009*a*).

In a previous study (Moxham et al. 2009a) we examined the historical accounts of vegetation of the Nepean Peninsula and highlighted the changing hind dune system from woodlands to Leptospermum laevigatum scrublands with the arrival of European land use and changes to disturbance regimes. It is thought that Leptospermum laevigatum communities were once restricted to a narrow band along the coast (Moxham et al. 2009a), indicating that this species may be a relatively recent component of the hind dune vegetation. Leptospermum laevigatum is a vigorous colonising species (Burrell 1981; Offor 1990; Bennett 1994), competitively excluding other species that inhabit similar niches, such as Melaleuca lanceolata subsp. lanceolata and Leucopogon parviflorus. Melaleuca lanceolata subsp. lanceolata and Leucopogon parviflorus have remained relatively stable in frequency at Point Nepean since 1978 and vegetation dominated by these species occurs in areas that have had the least disturbance (Moxham et al. 2009a). However, the composition and thus structure of these hind dune communities appears to have changed with the increase in frequency of Leptospermum laevigatum and Polygala myrtifolia var. myrtifolia. Given the probable historical distribution of Leptospermum laevigatum (see below, Moxham et al. 2009a) these results indicate that the current hind dune vegetation may be forming new communities in this landscape. Indeed at a statewide level Lunt et al. (2010) indicate that changes brought about by woody plant invasion in coastal systems may reflect a more enduring longer-term process.

The management of vegetation with a history of varied and intensive disturbances in an urban landscape context provides challenges. What should be the objective of management and what vegetation types or transitional phases are desired? The various vegetation structures of Point Nepean reflect past and present disturbance underlying physical processes. The hind dune landscapes vary in structure and include small areas of grasslands and low woodlands and more extensive areas of shrublands. Some of these vegetation communities are now rare in the landscape and have high conservation value (e.g. Coastal Moonah Woodland, calcareous swale grassland). Historically these hinterland areas may have been covered with woodlands and forests (Moxham et al. 2009a) but the changes since 1978 demonstrate an increasing cover of shrublands, a pattern that we expect to continue. Should we be actively managing to encourage development of the historical vegetation (e.g. open woodlands of Allocasuarina verticillata, Melaleuca lanceolata subsp. lanceolata, Banksia. integrifolia subsp. integrifolia and Acacia species), or manage the current composition to maintain the existing species and structure? A primary management aim might be to maintain the existing native species diversity in the National Park for the long-term. This could be undertaken by examining the interaction between the less common species and their habitat structure to prioritise management zones and strategies. Indeed the mosaic of coastal vegetation types representing a complete system is now becoming scarce due to increasingly urbanised landscapes and Point Nepean represents one of the last remaining examples of this complete coastal dune ecosystem (fore dune and hind dune system) in the region. However, as this area now occurs in a relatively densely-populated urban landscape, practical considerations such as potential fire hazards as well as human preference must influence the decision making process. The inherent dynamic nature of the shrublands dominated by Leptospermum laevigatum must also be considered as this will affect the resources required to direct or maintain vegetation structure and composition.

In summary, there has been widespread change in the coastal vegetation at Point Nepean, particularly in the hind dune landscape following the removal of human-induced disturbances. Areas of disturbed vegetation (including exotic and disturbed native vegetation), ruined/abandoned infrastructure, exposed coastal sites (such as blowouts, dunes and cliffs) and grasslands have decreased while scrub communities have increased. The increase in shrublands may have begun before the 1978 Parr-Smith and Smith survey. The coastal system is highly dynamic. Various vegetation states are evident and National Park management actions will depend on which state is desired and the location in the coastal landscape (e.g. swale, tertiary dune etc).

### Acknowledgements

The authors would like to thank Parks Victoria for land use history, Andrew Picone for field support. Josh Dorrough, Steve Sinclair, Anna Murphy, Arn Tolsma and an unknown reviewer for manuscript comments. This work was funded through the Port Phillip and Westernport Catchment Management Authority, the National Heritage Trust, the Victorian Department of Sustainability and Environment and Parks Victoria.

#### References

- Acosta, A., Ercole, S., Stanisci, A., De Patta Pillar, V. & Blasi, C. (2007) Coastal vegetation zonation and dune morphology in some Mediterranean ecosystems. *Journal of Coastal Research* 23, 1518–1524.
- Attiwill, P. & Wilson, B. (2004) Succession, disturbance and fire. In: *Ecology an Australian perspective* (Eds P Attiwll, B Wilson) (Oxford University Press, Melbourne)
- Begon, M., Harper, J.L. & Townsend, C.R. (1996) Ecology: individuals, populations and communities Third Edition. (Blackwell Science Ltd, Carlton)
- Bennett, L.T. (1994) The expansion of *Leptospermum laevigatum* on the Yanakie Isthmus, Wilsons Promontory, under changes in the burning and grazing regimes. *Australian Journal of Botany* 42, 555–564.
- Bird, E.C.F. (1975) The shaping of the Nepean Peninsula Victoria, Australia. *The Victorian Naturalist* 92, 132–141.
- Bridgewater, P. (1971) Practical application of the Zurich-Montpellier system of phytosociology. Proceedings of the Royal Society of Victoria 84, 255–262
- Burrell, J.P. (1981) Invasion of coastal heaths of Victoria by Leptospermum laevigatum (J. Gaertn.) F. Muell. Australian Journal of Botany 29, 747–764.
- Calder, W. (1972) *The natural vegetation pattern of the Mornington Peninsula*. PhD Thesis, The University of Melbourne.
- Calder, W. (1975) *Peninsula Perspectives. Vegetation on the Mornington Peninsula, Victoria.* Hedges & Bell, PL, Sponsored by National Heritage Trust of Australia (Victoria), Victorian State Government.
- Callaway, R.M. & Davis, F.W. (1993) Vegetation dynamics, fire, and the physical environment in coastal central California. *Ecology* 74, 1567–1578.
- Carr, G.W. (1993) Exotic flora of Victoria and its impact on indigenous biota. In: *Flora of Victoria*. (Eds DB Foreman, NG Walsh) pp. 256–289. (Inkata Press, North Ryde)
- Costello, D.A., Lunt, I.D. & Williams, J.E. (2000) Effects of invasion by the indigenous shrub *Acacia sophorae* on plant composition of coastal grasslands in south-eastern Australia. *Biological Conservation* 96, 113–121.
- Doing, H. (1985) Coastal fore dune zonation and succession in various parts of the world. *Vegetatio* 61, 65–75.
- DSE (2002) Flora and Fauna Guarantee Action Statement #141: Coastal Moonah Woodland. (Department of Sustainability and Environment, Melbourne)
- Fox, M.D. & Fox, B.J. (1986) The susceptibility of natural communities to invasion. In: *Ecology of biological invasions: an Australian perspective*. (Eds RH Groves, JJ Burdon) pp. 57–66. (Australian Academy of Science, Canberra)
- Harrington, J. (2000) An archaeological and historical overview of lime burning in Victoria. (Heritage Council Victoria, Melbourne)
- Hobbs, R.J. (1991) Disturbance a precursor to weed invasion in native vegetation. *Plant Protection Quarterly* 6, 99–104.
- Hobbs, R.J. & Huenneke, L.F. (1992) Disturbance, diversity, and invasion: implications for conservation. *Conservation Biology* 6; 324–337.
- Hollinshed, C.N. (1982) *Lime Land Leisure: peninsula history of the Shire of Flinders*. (Shire of Flinders, Rosebud)
- Karle, S.V., van den Bogert, J.C.J.M. & Berendse, F. (2004) Changes in soil and vegetation during dune slack succession. *Journal of Vegetation Science* 15, 209–218.
- Kent, P. & Coker, P. (1992) Vegetation description and analysis: A practical approach. (John Wiley and Sons, London)

- Kirkpatrick, J.B. (1975) Vegetation change in a suburban coastal reserve. *Australian Geographical Studies* 13, 137–153.
- Lavorel, S. (1999) Ecological diversity and resilience of Mediterranean vegetation to disturbance. *Diversity and Distributions* 5, 3–13.
- Lewis, R.R. (1982) Creation and restoration of coastal plant communities. (CRC Press, Florida)
- Lichter, J. (2000) Colonisation constraint during primary succession on coastal Lake Michigan sand dunes. *Journal of Ecology* 88, 825–839.
- Lunt, I.D. (1998) Allocasuarina (Casuarinaceae) invasion of unburnt coastal woodland at Ocean Grove, Victoria: structural changes 1971–2000. Australian Journal of Botany 42, 649–656.
- Lunt, I.D., Winsemius, L.M., McDonald, S.P., Morgan, J.W. & Dehaan, R.L. (2010) How widespread is woody plant encroachment in temperate Australia? Changes in woody vegetation cover in lowland woodland and coastal ecosystems in Victoria from 1989 to 2005. *Journal of Biogeography* 37: 722–732.
- Maun, M.A. (2009) *The Biology of Coastal Sand Dunes*. (Oxford University Press Inc., New York)
- McGregor, G. & Johnstone, P. (1987) *Point Nepean: A Proposed National Park Draft Plan of Management. A project funded by the Commonwealth/State Bicentennial Program.* (Department of Conservation, Forests and Lands, Victoria)
- McMahon, A.R.G., Carr, G.W., Bedggood, S.E., Hill, R.J. & Pritchard, A.M. (1996) Prescribed fire and control of coast wattle (*Acacia sophorae* (Labill.) R.Br.) invasion in coastal heath, south-west Victoria. In: *Fire and Biodiversity – the effects* and effectiveness of fire management. pp. 87–96. Biodiversity Series, Paper No. 8, Biodiversity Unit. (Department of Environment, Sport and Territories, Canberra)
- Miller, T.E., Gornish, E.S. & Buckley, H.L. (2010) Climate and coastal dune vegetation: disturbance, recovery, and succession. *Plant Ecology* 206, 97–104.
- Molnar, C.D., Fletcher, D. & Parsons, R.F. (1989) Relationships between heath and *Leptospermum laevigatum* scrub at Sandringham, Victoria. *Proceedings of the Royal Society of Victoria* 101, 77–87.
- Moxham, C., Sinclair, S., Walker, G. & Douglas, I. (2009a) The vegetation of the Nepean Peninsula, Victoria – an historical perspective. *Cunninghamia* 11, 27–47.
- Moxham, C., Cheal, D. & Turner, V. (2009b) Defining the Floristic Community Coastal Moonah Woodland in the Gippsland Plain Bioregion. *The Victorian Naturalist* 126, 36–43.
- Oates, A. & Taranto, M. (2001) *Vegetation mapping of the Port Phillip and Westernport region.* (Department of Sustainability and Environment, Melbourne)
- Offor, T. (1990) What future for the sandy heaths of Wilson's Promontory? *The Victorian Naturalist* 107, 120–123.
- O'Neill, F. (1988) *Point Nepean: A History.* (Department of Conservation, Forests and Lands, Melbourne)
- Ough, K. (2001). Regeneration of wet forest flora a decade after clear-felling or wildfire is there a difference? *Australian Journal of Botany* 49, 645–664.
- Patton, R.T. (1934) Coastal Sand Dunes. Proceedings of the Royal Society of Victoria 47, 135–157.
- Parkes, D., Newell, G. & Cheal, D. (2003) Assessing the quality of native vegetation: The 'habitat hectares' approach. *Ecological Management and Restoration* 4, 29–38.
- Parks Victoria (2004) Park Notes Mornington Peninsula National Park – Student Guide to Point Nepean. Parks Victoria.
- Parr-Smith, G.A. & Smith, P.G. (1978) *The Terrestrial Vegetation* of *Point Nepean*. (National Parks and Wildlife Service, Melbourne) (Unpublished report)

- Power, S., Robinson, S. & Turnbull-Ward, A. (1985) Analysis of the heritage significance of the Commonwealth holdings at Point Nepean/Portsea. Monash University Environmental Report No. 23, Clayton.
- Sacheti, U. & Scott, G.A.M. (1986) The vegetation ecology of a coastal sand dune in south-eastern Australia: Gunnamatta Beach. Proceedings of the Royal Society of Victoria 98, 73–86.
- Searle, S. (1991) *The rise and demise of the Black Wattle bark industry in Australia.* Technical Paper No. 1. (CSIRO Division of Forestry, Yarralumla)
- Sousa, W.P. (1984) The role of disturbance in natural communities. Annual Review of Ecological Systematics 15, 353–391.
- Specht, R.L. (1970) Vegetation. In: *The Australian Environment*. (Ed. GW Leeper) 4<sup>th</sup> edition. (CSIRO publishing, Melbourne)
- Specht, R.L. & Specht, A. (1999) Australian Plant communities; Dynamics of structure, growth and biodiversity. (Oxford University Press, Oxford)
- Spillane, A.E. (1971) Aboriginal relics on the Mornington Peninsula. *The Victorian Naturalist* 88, 336–341.
- Sutherland, A. (1888) *Victoria and its metropolis past and present.* Vol. 1. (McCarron, Bird and Co. Publishers, Melbourne)
- Turner, J.S., Carr, S.G.M. & Bird, E.C.F. (1962) The dune succession at corner inlet, Victoria. *Proceedings of the Royal Society of Victoria* 75, 17–33.
- van der Maarel, E., Boot, R., van Dorp, D. & Rijntjes, J. (1985) Vegetation succession on the dunes near Oostvoorne, The Netherlands; a comparison of the vegetation in 1959 and 1980. *Vegetatio* 58, 2137–187.
- Walker, J., Thompson, C.H., Fergus, I.F., Tunstall, B.R. (1981) Chapter 9 Plant succession and soil development in coastal sand dunes of subtropical eastern Australia. In: *Forest succession: concepts and application*. (Eds DC West, HH Shugart, DB Botkin) pp. 107–131. (Springer-Verlag, New York)
- Walsh, N.G. & Stajsic, V. (2007) A census of the vascular plants of Victoria. Eighth Edition. (National Herbarium of Victoria, Royal Botanic Gardens, Melbourne)
- Weiss, P.W. & Noble, I.R. (1984) Status of coastal dune communities invaded by *Chrysanthemoides monilifera*. *Australian Journal* of Ecology 9: 93–98.
- Woodgate, P.W., Peel, B.D., Coram, J.E., Ritman, K.T. & Lewis, A. (1996) Old-growth forest studies in Victoria, Australia Concepts and principles. *Forest Ecology and Management* 85, 79–94.
- Zbigniew, D. & Stefania, L. (2007) A functional analysis of vegetation dynamics in abandoned and restored limestone grasslands. *Journal of Vegetation Science* 18, 203–212.

Manuscript accepted 4 November 2010